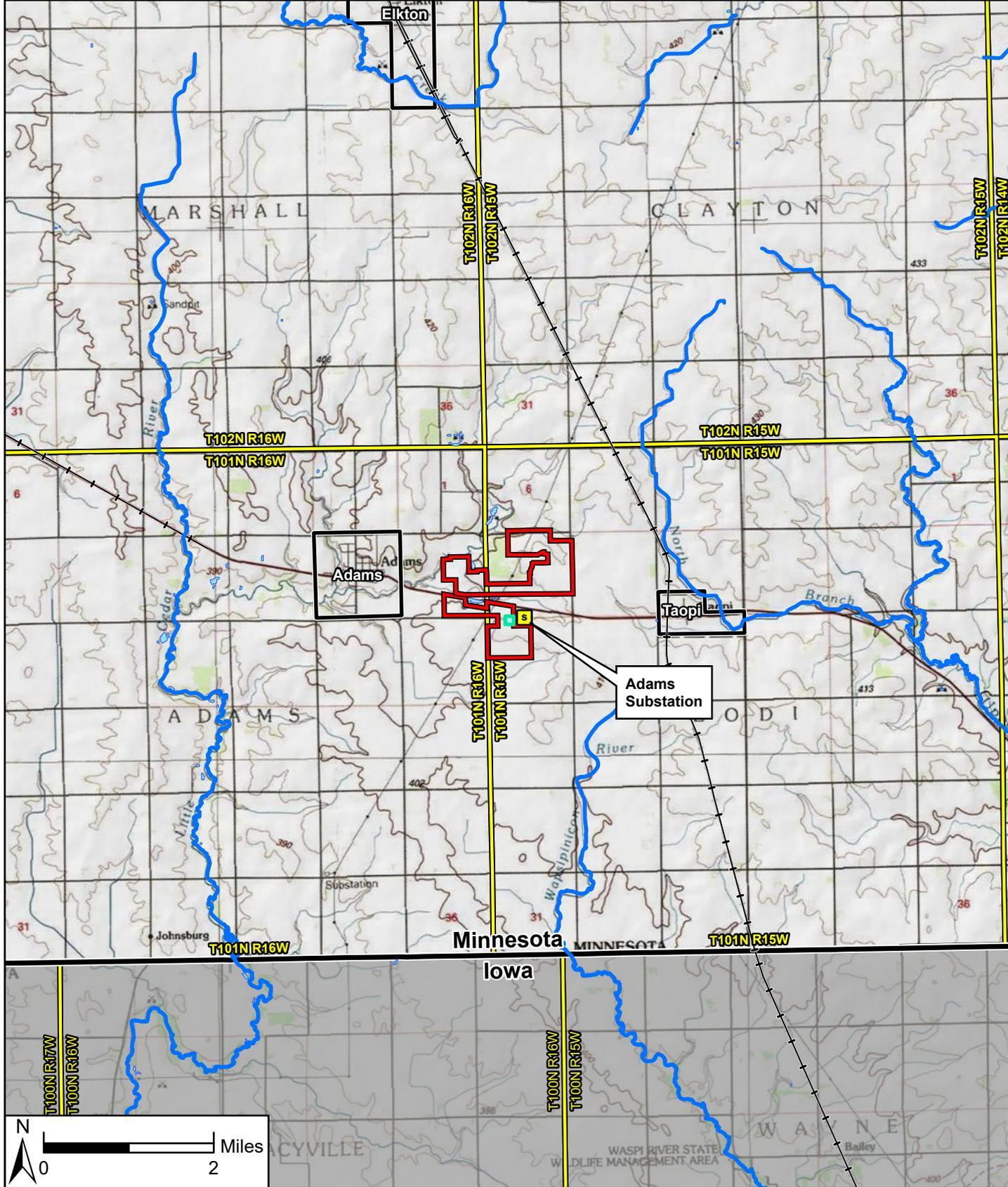


Appendix A

Maps

Louise Solar Project
Mower County, Minnesota

This page is intentionally blank



Data Source(s): Westwood (2021); MNDNR (Various Dates); US Census Bureau (2019); NED (2016); Ducks Unlimited, and St. Mary's University of Minnesota (2015); USGS NHD Dataset (2013); USFWS NWI (2017); Esri USGS Topo Basemap (Accessed 2021).



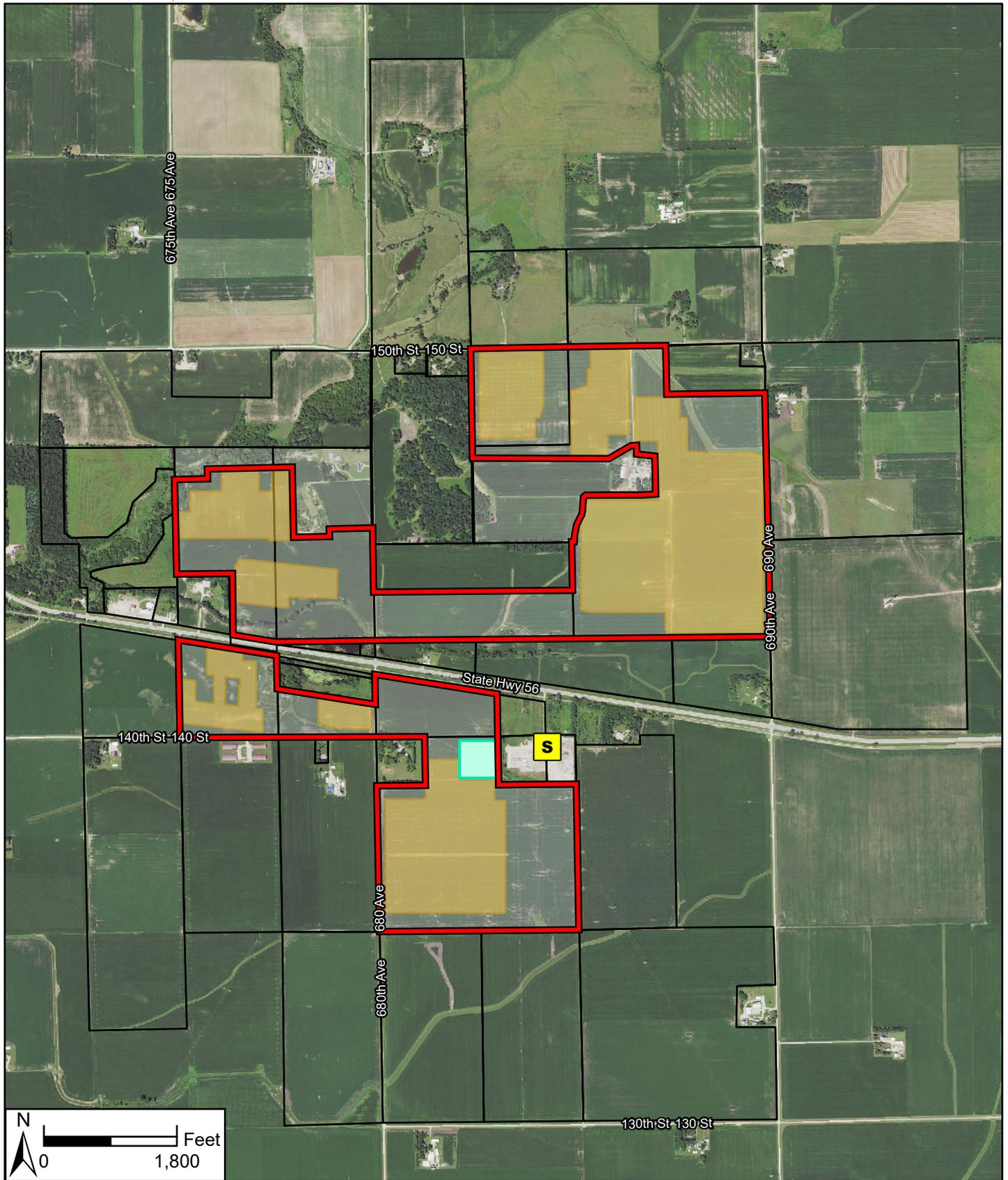
Legend

- Project Area Boundary
- Project Substation
- Existing Substation
- NHD Flowline
- NHD Waterbody
- Railroad
- Municipal Boundary
- County Boundary
- State Boundary
- PLS Township Boundary

Louise Solar Project
Mower County, Minnesota

Project Location

Map Document: N:\00114192.01\GIS\ArcPro\Louise Solar Permit Maps\Louise Solar Permit Maps.aprx - 1/29/2021 11:06 AM bmrhardel



Data Source(s): Westwood (2021); MNDNR (Various Dates); US Census Bureau (2019); NED (2016); Ducks Unlimited, and St. Mary's University of Minnesota (2015); USGS - NHD Dataset (2013); USFWS NWI (2017); USGS (2019).

Westwood
Toll Free (888) 937-5150 westwoodps.com
Westwood Professional Services, Inc.



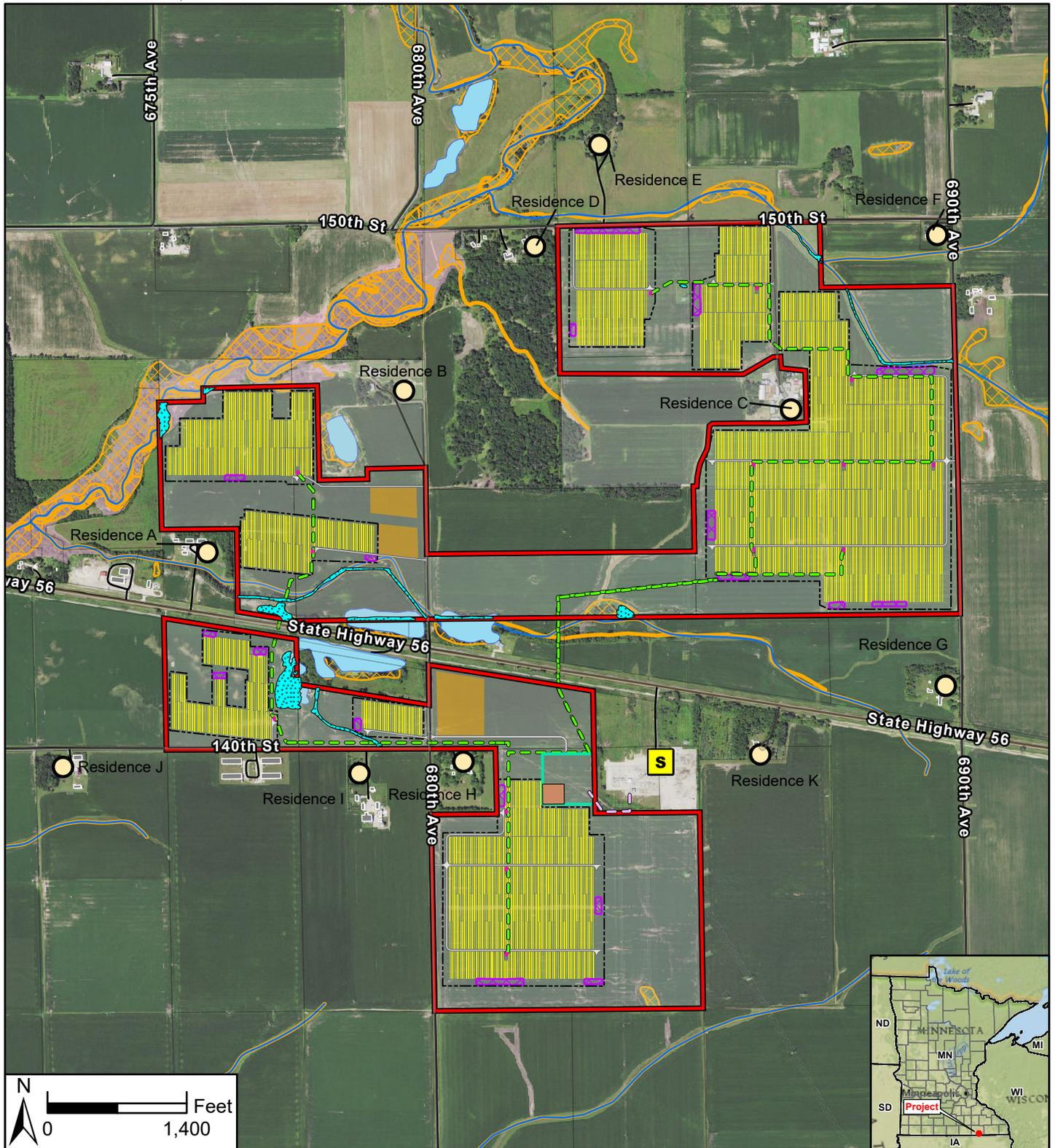
Legend

- Project Area Boundary
- Participating Parcel
- Non-Participating Parcel
- Project Substation
- Existing Substation
- Preliminary Development Area
- Road
- County Boundary
- Municipal Boundary

Louise Solar Project

Mower County, Minnesota

Land Control and Development Areas



Data Source(s): Westwood (2021); MNDNR (Various Dates); US Census Bureau (2019); NED (2016); Ducks Unlimited; and St. Mary's University of Minnesota (2015); USGS NHD Dataset (2013); USFWS NWI (2017); USGS (2019, 2017).

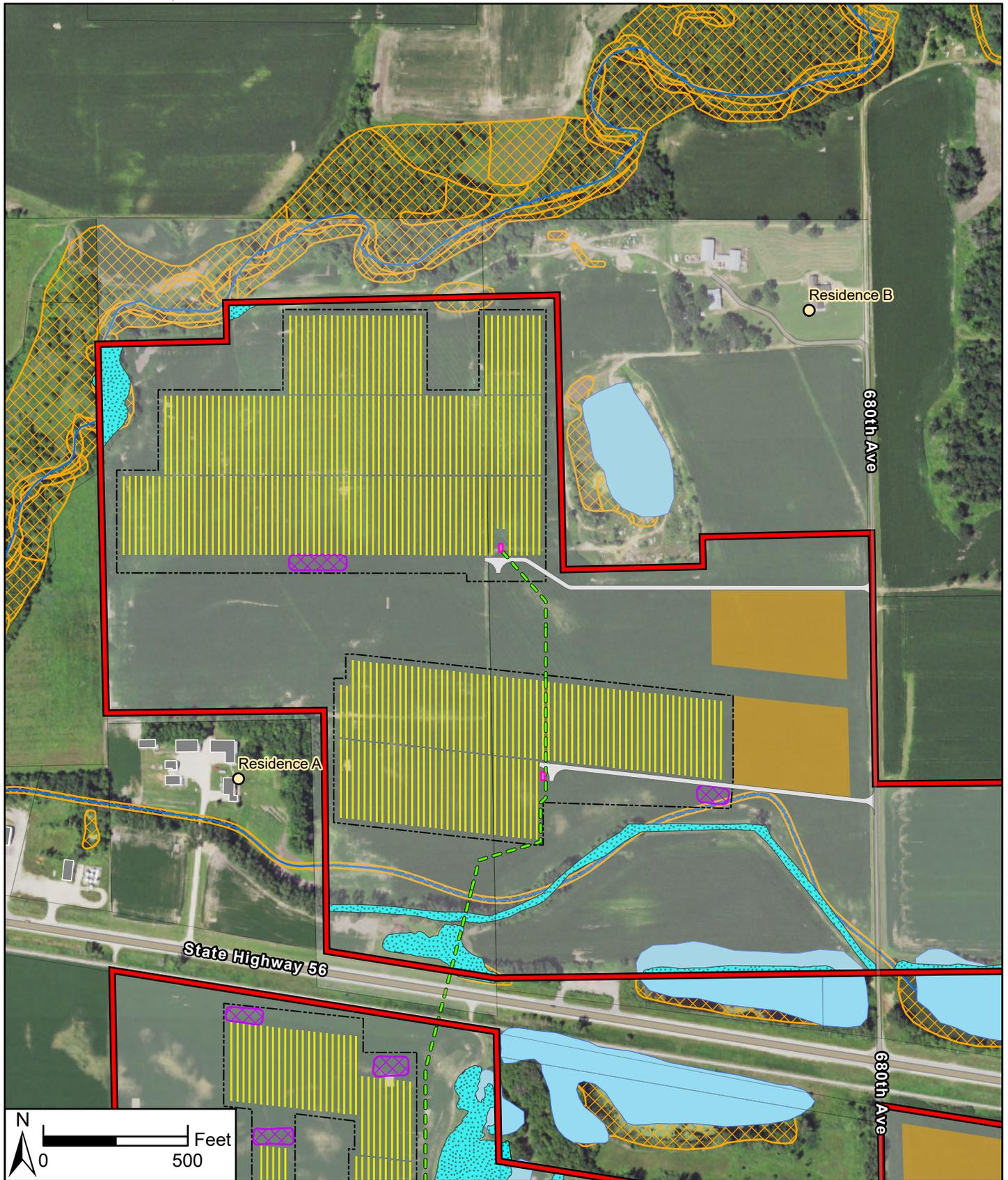
- Legend**
- Project Area Boundary
 - Project Substation
 - Proposed O&M Building
 - Existing Substation
 - Solar Array
 - Inverter
 - Proposed Transmission Line
 - Proposed Collection
 - Adjacent Residence
 - Building Footprint
 - Proposed Access Road
 - Proposed Fence
 - Laydown Yard
 - Stormwater Pond
 - Participating Parcel
 - Non-Participating Parcel
 - FEMA Flood Zones
 - NHD Flowline
 - NHD Waterbody
 - Field Delineated Wetland
 - NWI Wetland
 - Road
 - County Boundary
 - Municipal Boundary

Louise Solar Project

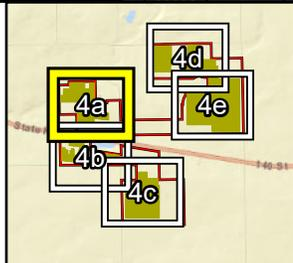
Mower County, Minnesota

Preliminary Project Layout

Map Document: N:\0014182_01\GIS\ArcPro\Louise Solar Permit Maps\Louise Solar Permit Maps.aprx - 1/26/2021, 2:35 PM lbnhardeh



Data Source(s): Westwood (2021); MNDNR (Various Dates); US Census Bureau (2019); NED (2016); Ducks Unlimited, and St. Mary's University of Minnesota (2015); USGS - NHD Dataset (2013); USFWS NWI (2017); USGS (2019, 2017).



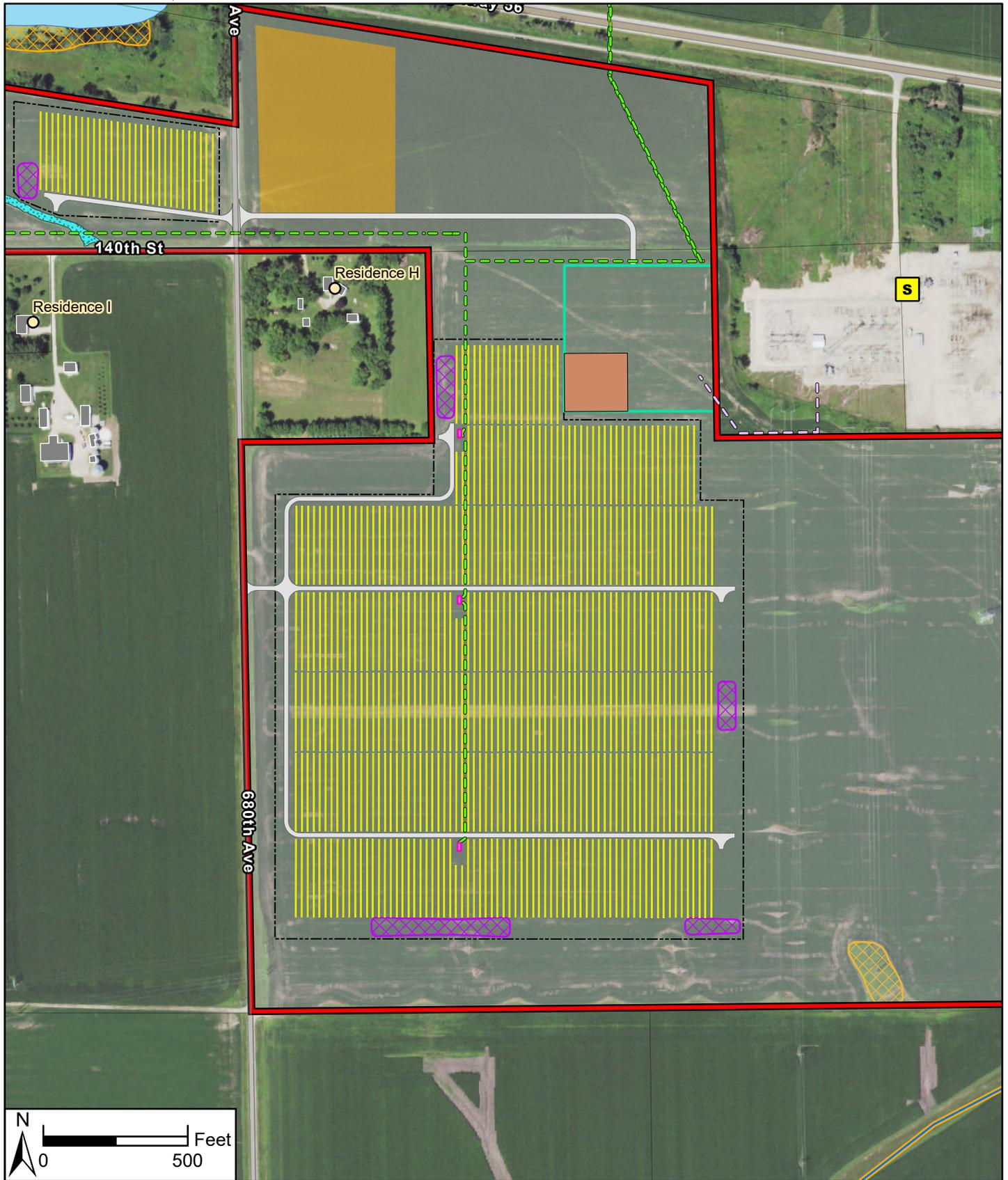
Legend

- Solar Array
- Inverter
- Adjacent Residence
- Building Footprint
- Proposed Access Road
- Proposed Fence
- Laydown Yard
- Stormwater Pond
- Participating Parcel
- Non-Participating Parcel
- County Boundary
- NHD Flowline
- NHD Waterbody
- Field Delineated Wetland
- NWI Wetland

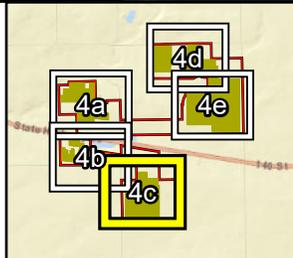
Louise Solar Project

Mower County, Minnesota

Preliminary Project Layout



Data Source(s): Westwood (2021); MNDNR (Various Dates); US Census Bureau (2019); NED (2016); Ducks Unlimited, and St. Mary's University of Minnesota (2015); USGS - NHD Dataset (2013); USFWS NWI (2017); USGS (2019, 2017).



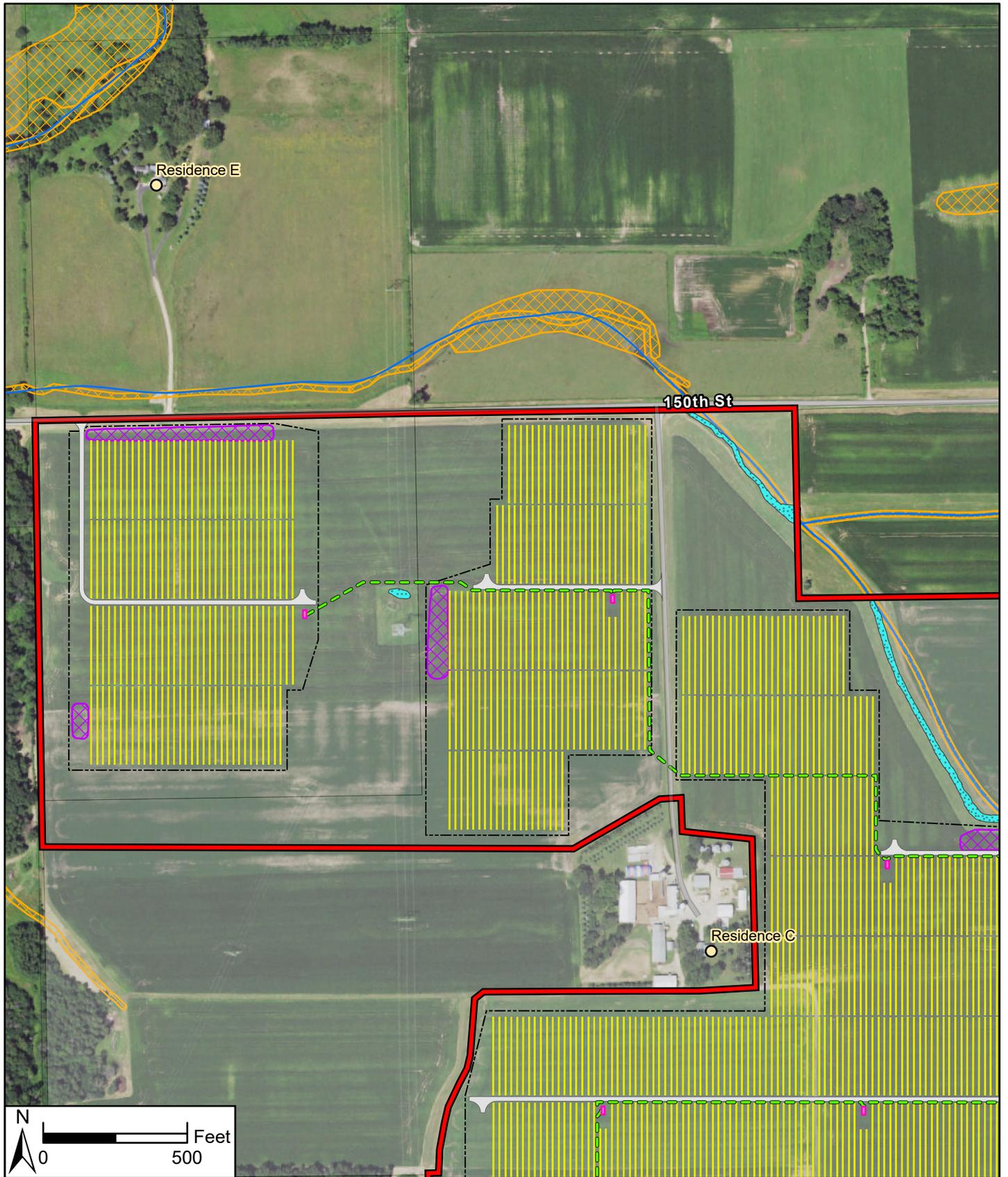
Legend		
S Existing Substation	○ Adjacent Residence	□ Non-Participating Parcel
 Proposed O&M Building	 Building Footprint	 NHD Flowline
 Project Substation	 Proposed Access Road	 NHD Waterbody
 Solar Array	 Proposed Fence	 Field Delineated Wetland
 Inverter	 Laydown Yard	 NWI Wetland
 Proposed Transmission Line	 Stormwater Pond	□ County Boundary
	 Participating Parcel	

Louise Solar Project

Mower County, Minnesota

Preliminary Project Layout

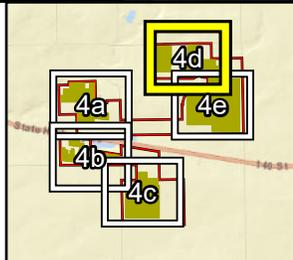
Map Document: N:\0014192.01\GIS\ArcPro\Louise Solar Permit Maps\Louise Solar Permit Maps.aprx - 1/26/2021 3:04 PM lbnhardeh



Data Source(s): Westwood (2021); MNDNR (Various Dates); US Census Bureau (2019); NED (2016); Ducks Unlimited, and St. Mary's University of Minnesota (2015); USGS - NHD Dataset (2013); USFWS NWI (2017); USGS (2019, 2017).



Toll Free (888) 937-5150 westwoodps.com
Westwood Professional Services, Inc.



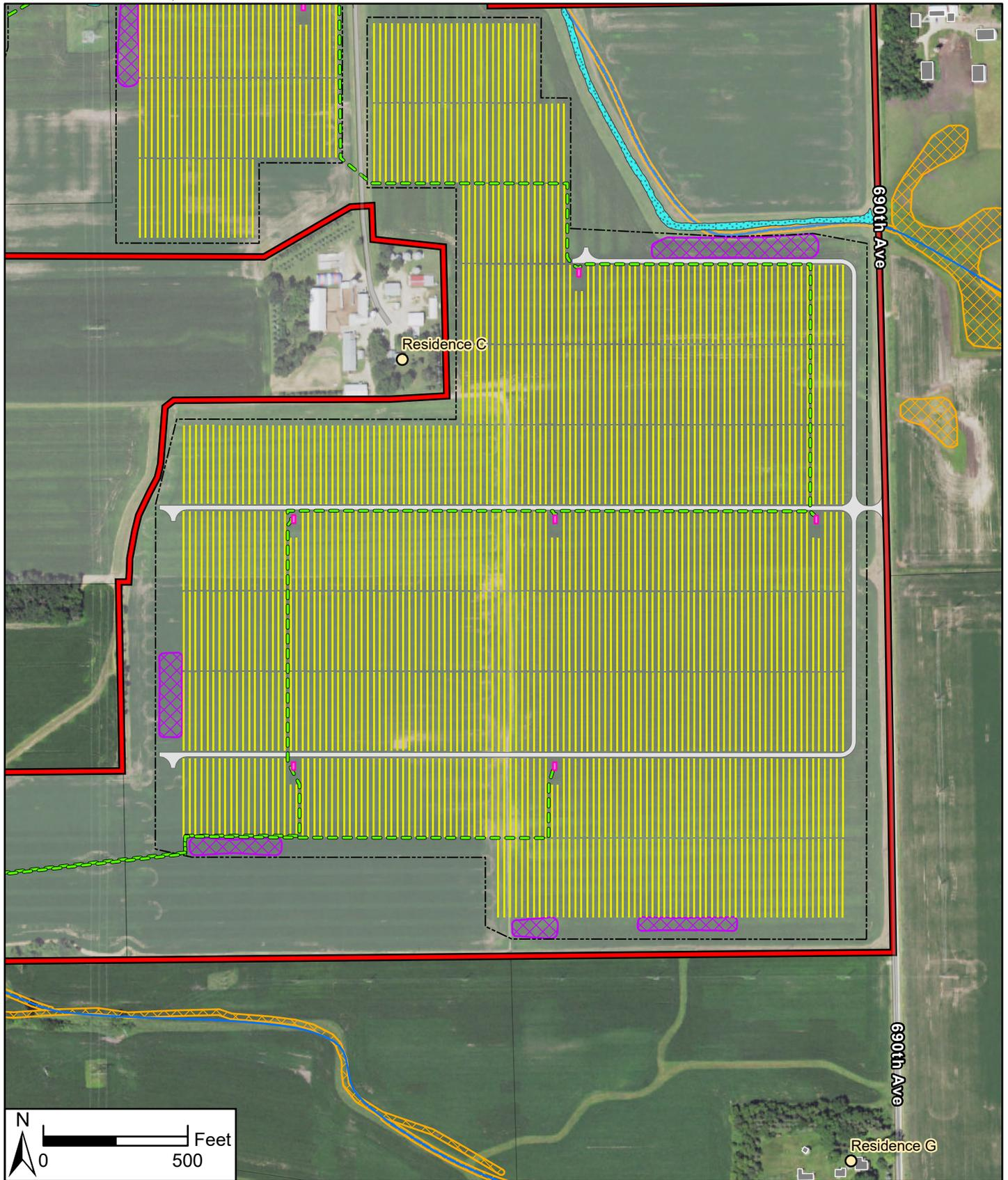
- Legend**
- Solar Array
 - Inverter
 - Adjacent Residence
 - Proposed Access Road
 - Proposed Fence
 - Stormwater Pond
 - Participating Parcel
 - Non-Participating Parcel
 - NHD Flowline
 - Field Delineated Wetland
 - NWI Wetland
 - County Boundary

Louise Solar Project

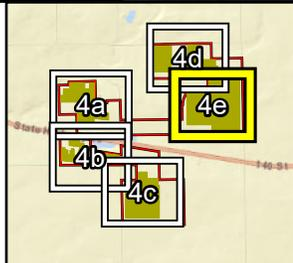
Mower County, Minnesota

Preliminary
Project Layout

MAP 4d



Data Source(s): Westwood (2021); MNDNR (Various Dates); US Census Bureau (2019); NED (2016); Ducks Unlimited, and St. Mary's University of Minnesota (2015); USGS - NHD Dataset (2013); USFWS NWI (2017); USGS (2019, 2017).



- Legend**
- Solar Array
 - Inverter
 - Adjacent Residence
 - Building Footprint
 - Proposed Access Road
 - Proposed Fence
 - Participating Parcel
 - Non-Participating Parcel
 - NHD Flowline
 - Field Delineated Wetland
 - NWI Wetland
 - Stormwater Pond
 - County Boundary

Louise Solar Project

Mower County, Minnesota

Preliminary Project Layout

MAP 4e