### STATE OF MINNESOTA PUBLIC UTILITIES COMMISSION

# SITE PERMIT FOR A SOLAR ENERGY GENERATING SYSTEM

IN

### **MOWER COUNTY**

## **ISSUED TO**

### LOUISE SOLAR, LLC

### PUC DOCKET NO. IP-7039/GS-20-647

In accordance with the requirements of Minnesota Statutes Chapter 216E and Minnesota Rules Chapter 7850 this site permit is hereby issued to:

### LOUISE SOLAR, LLC

The Permittee is authorized by this site permit to construct and operate an up to 50-megawatt solar energy generating system. The solar energy generating system and associated facilities shall be built and operated within the site identified in this permit and as portrayed in the official site maps, and in compliance with the conditions specified in this permit.

This site permit shall expire 30 years from the date of this approval.

Approved and adopted this \_ day of \_\_\_\_\_ BY ORDER OF

THE COMMISSION

Will Seuffert,

**Executive Secretary** 

To request this document in another format such as large print or audio, call 651.296.0406 (voice). Persons with a hearing or speech impairment may call using their preferred Telecommunications Relay Service or email consumer.puc@state.mn.us for assistance.

# Contents

LC	DUISE S	SOLAR, LLC	1
1	S	ITE PERMIT	1
	1.1	Preemption	1
2	F	PROJECT DESCRIPTION	1
	2.1	Associated Facilities	1
	2.2	Project Location	2
3	0	DESIGNATED SITE	2
4	0	SENERAL CONDITIONS	2
	4.1	Permit Distribution	3
	4.2	Access to Property	3
	4.3	Construction and Operation Practices	3
	4.3.1	Field Representative	3
	4.3.2	Site Manager	4
	4.3.3	Employee Training and Education of Permit Terms and Conditions	4
	4.3.4	Public Services and Public Utilities	4
	4.3.5	Temporary Workspace	5
	4.3.6	Noise	5
	4.3.7	Aesthetics	5
	4.3.8	Topsoil Protection	5
	4.3.9	Soil Compaction	5
	4.3.10	Soil Erosion and Sediment Control	6
	4.3.11	Public Lands	6
	4.3.12	Wetlands and Water Resources	6
	4.3.13	Native Prairie	7
	4.3.14	Vegetation Removal	7
	4.3.15	Beneficial Habitat	8
	4.3.16	Vegetation Management Plan	8
	4.3.17	Application of Pesticides	9
	4.3.18	Invasive Species	9
	4.3.19	Noxious Weeds	9
	4.3.20	Roads 10	
	4.3.21	Archaeological and Historic Resources	10
	4.3.22	Interference	11
	4.3.23	Restoration	11

	4.3.24	Cleanup 11	
	4.3.25	Pollution and Hazardous Wastes	11
	4.3.26	Damages	12
	4.3.27	Public Safety	12
	4.3.28	Site Identification	12
	4.4	Feeder Lines	12
	4.5	Other Requirements	13
	4.5.1	Safety Codes and Design Requirements	13
	4.5.2	Other Permits and Regulations	13
5	S	PECIAL CONDITIONS	13
	5.1	Unanticipated Discoveries Plan	13
	5.2	Waterbody and Wetland Buffers	13
	5.3	Endangered Species Habitat	14
	5.4	Wildlife-Friendly Erosion Control	14
	5.5	Security Fencing	14
	5.6	MnDOT Conditions	14
	5.6.1	Access Roads	14
	5.6.2	Stormwater Runoff Calculations	14
	5.7	Shooting Star Trail	15
	5.8	Independent Monitor	15
6	D	ELAY IN CONSTRUCTION	15
7	С	OMPLAINT PROCEDURES	15
8	С	OMPLIANCE REQUIREMENTS	15
	8.1	Pre-Construction Meeting	16
	8.2	Pre-Operation Meeting	
	8.3	Site Plan	16
	8.4	Status Reports	16
	8.5	Labor Statistic Reporting	17
	8.6	In-Service Date	17
	8.7	As-Builts	17
	8.8	GPS Data	17
	8.9	Project Energy Production	17
	8.10	Emergency Response	18
	8.11	Extraordinary Events	18
	8.12	Wildlife Injuries and Fatalities	19
9	D	ECOMMISSIONING AND RESTORATION	19
	9.1	Decommissioning Plan	19

9.2	Site Restoration	19	
9.3	Abandoned Solar Installations	20	
10	COMMISSION AUTHORITY AFTER PERMIT ISSUANCE	20	
10.1	L Final Boundaries	20	
10.2	2 Expansion of Site Boundaries	20	
10.3	3 Periodic Review	20	
10.4	Modification of Conditions	20	
10.5	5		
10.6	5 Right of Entry	21	
11	PERMIT AMENDMENT	21	
12	TRANSFER OF PERMIT	21	
13	REVOCATION OR SUSPENSION OF THE PERMIT	22	
14	EXPIRATION DATE	22	
ATTAC	CHMENT 1	23	
MINN	ESOTA PUBLIC UTILITIES COMMISSIONCOMPLAINT HANDLING PROCEDURES FOR PERMITTED EN		
^	FACILITIES		
А. В.	Purpose Scope		
В. С.	Applicability		
С. D.	Definitions		
E.	Complaint Documentation and Processing		
F.	Reporting Requirements		
G.	Complaints Received by the Commission		
Н.	Commission Process for Unresolved Complaints		
I.	Permittee Contacts for Complaints and Complaint Reporting	4	
ΑΤΤΑ	CHMENT 2	5	
MINN	ESOTA PUBLIC UTILITIES COMMISSIONCOMPLIANCE FILING PROCEDURE FOR PERMITTED ENERG	jΥ	
	FACILITIES	1	
Α.	Purpose	1	
В.	Scope and Applicability	1	
C.	Definitions		
D.	Responsibilities	1	
PERM	IT COMPLIANCE FILINGS <sup>1</sup>	3	
ATTACHMENT 37			

### ATTACHMENTS

Attachment 1 – Complaint Handling Procedures for Permitted Energy Facilities Attachment 2 – Compliance Filing Procedure for Permitted Energy Facilities Attachment 3 – Site Maps

# 1 SITE PERMIT

The Minnesota Public Utilities Commission (Commission) hereby issues this site permit to Louise Solar, LLC (Permittee) pursuant to Minnesota Statutes Chapter 216E and Minnesota Rules Chapter 7850. This permit authorizes the Louise Solar, LLC to construct and operate an up to 50-megawatt solar energy generating system in Mower County, Minnesota, and as identified in the attached site maps, hereby incorporated into this document (Louise Solar Project).

### 1.1 Preemption

Pursuant to Minn. Stat. § 216E.10, this permit shall be the sole site approval required for the location, construction, and operation of the solar energy generating system and this permit shall supersede and preempt all zoning, building, or land use rules, regulations, or ordinances promulgated by regional, county, local and special purpose government.

## 2 PROJECT DESCRIPTION

The Louise Solar Project is an up to 50-megawatt solar energy generating facility to be located on approximately 325 acres in Lodi and Adams Townships in Mower County, Minnesota. The primary components of the solar facility include photovoltaic panels affixed to a linear groundmountedsingle-axis tracking system, solar inverters, belowground or aboveground electrical collection and communication lines, security fencing, access roads and parking lot, two weather stations, and an operation and maintenance building.

# 2.1 Associated Facilities

Associated facilities include below ground 34.5 kilovolt collection lines, a 34.5/161 kilovolt step-up substation, and an approximately 700-1,000 foot-long 161 kilovolt transmission line that connects the project substation to the existing ITC Midwest's Adams Substation, located near the east side of the proposed site, outside of the project boundary. A conditional use permit for the 161-kilovolt line will be obtained from Mower County.

### 2.2 Project Location

The project is located in the following:

County	Township Name	Township	Range	Section
Mower	Adams	101N	16W	12
	Lodi	101N	15W	7,18

### **3** DESIGNATED SITE

The site designated by the Commission for the Louise Solar Project is the site depicted on the site maps attached to this permit.

The Land Control Area is approximately one mile east of Adams and 1.3 miles west of Taopi, Minnesota. State Highway 56 bisects the northern and southern portions of the project. The Project Area is bordered on the north by 150th Street, on the southwest by 680th street and 140th street, and the east by 690th street. The Project Area is not bordered by a street on the southern edge but is bisected by 680th Street.

The layout represents the approximate location of photovoltaic tracker rows and associated facilities within the project boundary and identifies a layout that seeks to minimize the overall potential human and environmental impacts of the project, which were evaluated in the permitting process. The project boundary serves to provide the Permittee with the flexibility to make minor adjustments to the layout to accommodate requests by landowners, local government units, federal and state agency requirements, and unforeseen conditions encountered during the detailed engineering and design process. Any modification to the location of a photovoltaic tracker row or other associated facility depicted in the preliminary layout shall be done in such a manner to have comparable overall human and environmental impacts and shall be specifically identified in the site plan pursuant to Section 8.3.

### 4 GENERAL CONDITIONS

The Permittee shall comply with the following conditions during construction and operation of the solar energy generating system and associated facilities over the life of this permit.

# 4.1 Permit Distribution

Within 30 days of permit issuance, the Permittee shall send a copy of the permit and the complaint procedures to any regional development commission, county auditor and environmental office, and city and township clerk in which any part of the site is located.

Within 30 days of permit issuance, the Permittee shall provide all affected landowners with a copy of this permit and the complaint procedures. In no case shall the landowner receive this site permit and complaint procedures less than five days prior to the start of construction on their property. An affected landowner is any landowner or designee that is within or adjacent to the permitted site.

# 4.2 Access to Property

The Permittee shall contact landowners prior to entering the property or conducting maintenance within the site, unless otherwise negotiated with the affected landowner.

# 4.3 Construction and Operation Practices

The Permittee shall comply with the construction practices, operation and maintenance practices, and material specifications described in the *February 11, 2021 Site Permit Application* and the record of the proceedings unless this permit establishes a different requirement in which case this permit shall prevail.

# 4.3.1 Field Representative

The Permittee shall designate a field representative responsible for overseeing compliance with the conditions of this permit during construction of the project. This person shall be accessible by telephone or other means during normal business hours throughout site preparation, construction, cleanup, and restoration.

The Permittee shall file with the Commission the name, address, email, phone number, and emergency phone number of the field representative 14 days prior to commencing construction. The Permittee shall provide the field representative's contact information to affected landowners, residents, local government units and other interested persons 14 days prior to commencing construction. The Permittee may change the field representative at any

time upon notice to the Commission, affected landowners, residents, local government units and other interested persons.

## 4.3.2 Site Manager

The Permittee shall designate a site manager responsible for overseeing compliance with the conditions of this permit during the commercial operation and decommissioning phases of the project. This person shall be accessible by telephone or other means during normal business hours for the life of this permit.

The Permittee shall file with the Commission the name, address, email, phone number, and emergency phone number of the site manager 14 days prior to commercial operation of the facility. The Permittee shall provide the site manager's contact information to affected landowners, residents, local government units and other interested persons 14 days prior to commercial operation of the facility. The Permittee may change the site manager at any time upon notice to the Commission, affected landowners, local government units and other interested persons.

# 4.3.3 Employee Training and Education of Permit Terms and Conditions

The Permittee shall inform and educate all employees, contractors, and other persons involved in the construction and ongoing operation of the solar energy generating system of the terms and conditions of this permit.

# 4.3.4 Public Services and Public Utilities

During construction, the Permittee shall minimize any disruption to public services and public utilities. To the extent disruptions to public services or public utilities occur these will be temporary, and the Permittee will restore service promptly. Where any impacts to utilities have the potential to occur the Permittee will work with both landowners and local agencies to determine the most appropriate mitigation measures if not already considered as part of this permit.

The Permittee shall cooperate with county and city road authorities to develop appropriate signage and traffic management during construction.

### 4.3.5 Temporary Workspace

Temporary workspace and equipment staging areas shall be selected to limit the removal and impacts to vegetation. Temporary workspace shall not be sited in wetlands or native prairie as defined in sections 4.3.10 and 4.3.11. Temporary workspace shall be sited to comply with standards for development of the shorelands of public waters as defined in Section 4.3.10. Temporary easements outside of the authorized site boundary will be obtained from affected landowners through rental agreements and are not provided for in this permit.

## 4.3.6 Noise

The Permittee shall comply with noise standards established under Minn. R. 7030.0100 to 7030.0080, at all times at all appropriate locations during operation of the facility. Construction and maintenance activities shall be limited to daytime working hours to the extent practicable to ensure nighttime noise level standards will not be exceeded. All construction equipment shall be fitted with appropriate mufflers during construction and lower-noise equipment shall be installed, where practical, to help comply with state noise standards.

# 4.3.7 Aesthetics

The Permittee shall consider input pertaining to visual impacts from landowners and land management agencies. Care shall be used to preserve the natural landscape, minimize tree removal and prevent any unnecessary destruction of the natural surroundings in the vicinity of the project during construction and operation.

# 4.3.8 Topsoil Protection

The Permittee shall implement measures to protect and segregate topsoil from subsoil on all lands unless otherwise negotiated with the affected landowner.

# 4.3.9 Soil Compaction

The Permittee shall implement measures to minimize soil compaction of all lands during all phases of the project's life and shall confine compaction to as small an area as practicable.

# 4.3.10 Soil Erosion and Sediment Control

The Permittee shall implement erosion prevention and sediment control practices recommended by the Minnesota Pollution Control Agency (MPCA) Construction Stormwater Program. If construction of the facility disturbs more than one acre of land or is sited in an area designated by the MPCA as having potential for impacts to water resources, the Permittee shall obtain a National Pollutant Discharge Elimination System/State Disposal System (NPDES/SDS) Construction Stormwater Permit from the MPCA that provides for the development of a Stormwater Pollution Prevention Plan (SWPPP) that describes methods to control erosion and runoff.

The Permittee shall implement reasonable measures to minimize erosion and sedimentation during construction and shall employ perimeter sediment controls, protect exposed soil by promptly planting, seeding, using erosion control blankets and turf reinforcement mats, stabilizing slopes, protecting storm drain inlets, protecting soil stockpiles, and controlling vehicle tracking. Contours shall be graded as required so that all surfaces provide for proper drainage, blend with the natural terrain, and are left in a condition that will facilitate revegetation and prevent erosion. All areas disturbed during construction of the facilities shall be returned to pre-construction conditions.

### 4.3.11 Public Lands

In no case shall photovoltaic tracker rows and associated facilities including foundations, access roads, underground cable, and transformers, be located in the public lands identified in Minn. R. 7850.4400, subp. 1, or in federal waterfowl production areas. Photovoltaic tracker rows and associated facilities shall not be located in the public lands identified in Minn. R. 7850.4400, subp. 3, unless there is no feasible and prudent alternative.

### 4.3.12 Wetlands and Water Resources

Photovoltaic tracker rows and associated facilities, including access roads, underground cable and transformers shall not be placed in public waters and public waters wetlands, as shown on the public water inventory maps prescribed by Minnesota Statutes Chapter 103G, except that electric collector or feeder lines may cross or be placed in public waters or public waters wetlands subject to permits and approvals by the Minnesota Department of Natural Resources (DNR) and the United States Army Corps of Engineers (USACE), and local units of government as implementers of the Minnesota Wetlands Conservation Act. Photovoltaic tracker rows and associated facilities including foundations, access roads, underground cable and transformers,

shall be located in compliance with the standards for development of the shorelands of public waters as identified in Minn. R. 6120.3300, and as adopted, Minn. R. 6120.2800, unless there is no feasible and prudent alternative.

Construction in wetland areas shall occur during frozen ground conditions to minimize impacts, to the extent feasible. When construction during winter is not possible, wooden or composite mats shall be used to protect wetland vegetation. Soil excavated from the wetlands and riparian areas shall be contained and managed in accordance with all applicable wetland permits. Wetlands and riparian areas shall be accessed using the shortest route possible in order to minimize travel through wetland areas and prevent unnecessary impacts.

Wetland and water resource areas disturbed by construction activities shall be restored to preconstruction conditions in accordance with the requirements of applicable state and federal permits or laws and landowner agreements. All requirements of the USACE, DNR, and local units of government shall be met.

## 4.3.13 Native Prairie

Solar panels and associated facilities including foundations, access roads, collector and feeder lines, underground cable, and transformers shall not be placed in native prairie, as defined in Minn. Stat. § 84.02, subd. 5, unless addressed in a prairie protection and management plan and shall not be located in areas enrolled in the Native Prairie Bank Program. Construction activities, as defined in Minn. Stat. § 216E.01, shall not impact native prairie unless addressed in a prairie protection and management plan.

The Permittee shall prepare a prairie protection and management plan in consultation with the DNR if native prairie, as defined in Minn. Stat. § 84.02, subd. 5, is identified within the site boundaries. The Permittee shall file the plan 30 days prior to submitting the site plan required by Section 8.3 of this permit. The plan shall address steps that will be taken to avoid impacts to native prairie and mitigation to unavoidable impacts to native prairie by restoration or management of other native prairie areas that are in degraded condition, by conveyance of conservation easements, or by other means agreed to by the Permittee, the DNR, and the Commission.

### 4.3.14 Vegetation Removal

The Permittee shall disturb or clear vegetation on the site only to the extent necessary to assure suitable access for construction, and for safe operation and maintenance of the project.

The Permittee shall minimize the number of trees removed in selecting the site layout specifically preserving to the maximum extent practicable windbreaks, shelterbelts, living snow fences, and other vegetation, to the extent that such actions do not violate sound engineering principles or interfere with the operation of the facility.

# 4.3.15 Beneficial Habitat

The Permittee shall implement site restoration and management practices that provide for native perennial vegetation and foraging habitat beneficial to gamebirds, songbirds, and pollinators; and that improve soil water retention and reduce storm water runoff and erosion. To ensure continued management and recognition of beneficial habitat, the Permittee is encouraged to meet the standards for Minnesota's Habitat Friendly Solar Program by submitting project plans, seed mixes, a completed project planning assessment form, and any other applicable documentation used to meet the standard to the Board of Water and Soil Resources (BWSR). All documents required by BWSR for meeting Habitat Friendly Solar Certification and maintenance of that Certification should also be filed with the Commission.

# 4.3.16 Vegetation Management Plan

The Permittee shall develop a vegetation management plan using best management practices established by the DNR and BWSR. The vegetation management plan shall be prepared in coordination with the Department of Commerce, DNR, BWSR, and MPCA. The vegetation managementplan and documentation of the coordination efforts between the permittee and the coordinating agencies shall be filed at least 14 days prior to the preconstruction meeting. The Permittee shall provide all affected landowners with copies of the plan.

The vegetation management plan must include the following:

- Management objectives addressing short term (Year 0-5, seeding and establishment) and long term (Year5 through the life of the permit) goals.
- A description of planned restoration and vegetation management activities, including how the site will be prepared, timing of activities, how seeding will occur (broadcast, drilling, etc.), and the types of seed mixes to be used.
- A description of how the site will be monitored and evaluated to meet management goals.
- A description of the management tools used to maintain vegetation (*e.g.*, mowing, spot spraying, hand removal, fire, grazing, etc.), including the timing and frequency of maintenance activities.

- Identification of the third-party (*e.g.*, consultant, contractor, site manager, etc.) responsible for restoration, monitoring, and long-term vegetation management of the site.
- Identification of on-site noxious weeds and invasive species (native and non-native) and the monitoring and management practices to be utilized.
- A site plan showing how the site will be revegetated and that identifies the corresponding seed mixes. Best management practices should be followed concerning seed mixes, seeding rates, and cover crops.

# 4.3.17 Application of Pesticides

The Permittee shall restrict pesticide use to those pesticides and methods of application approved by the Minnesota Department of Agriculture (MDA), DNR, and the U.S. Environmental Protection Agency (EPA). Selective foliage or basal application shall be used when practicable. All pesticides shall be applied in a safe and cautious manner so as not to damage adjacent properties including crops, orchards, tree farms, apiaries, or gardens. The Permittee shall contact the landowner or designee to obtain approval for the use of pesticide at least 14 days prior to any application on their property. The landowner may request that there be no application of pesticides on any part of the site within the landowner's property. The Permittee shall provide notice of pesticide application to affected landowners and known beekeepers operating apiaries within three miles of the project site at least 14 days prior to such application.

# 4.3.18 Invasive Species

The Permittee shall employ best management practices to avoid the potential introduction and spread of invasive species on lands disturbed by project construction activities. The Permittee shall develop an Invasive Species Prevention Plan to prevent the introduction and spread of invasive species on lands disturbed by project construction activities and file with the Commission 30 days prior to the pre-construction meeting.

# 4.3.19 Noxious Weeds

The Permittee shall take all reasonable precautions against the spread of noxious weeds during all phases of construction. When utilizing seed to establish temporary and permanent vegetative cover on exposed soil the Permittee shall select site appropriate seed certified to be free of noxious weeds. To the extent possible, the Permittee shall use native seed mixes. The Permittee shall consult with landowners on the selection and use of seed for replanting.

### 4.3.20 Roads

The Permittee shall advise the appropriate governing bodies having jurisdiction over all state, county, city or township roads that will be used during the construction phase of the project. Where practical, existing roadways shall be used for all activities associated with construction of the facility. Oversize or overweight loads associated with the facility shall not be hauled across public roads without required permits and approvals.

The Permittee shall locate all perimeter fencing and vegetative screening in a manner that does not interfere with routine road maintenance activities and allows for continued safe travel on public roads.

The Permittee shall construct the least number of site access roads it can. Access roads shall not be constructed across streams and drainage ways without the required permits and approvals. Access roads shall be constructed in accordance with all necessary township, county or state road requirements and permits.

The Permittee shall promptly repair private roads or lanes damaged when moving equipment or when accessing construction workspace, unless otherwise negotiated with the affected landowner.

### 4.3.21 Archaeological and Historic Resources

The Permittee shall make every effort to avoid impacts to identified archaeological and historic resources when constructing the facility. In the event that a resource is encountered, the Permittee shall consult with the State Historic Preservation Office (SHPO) and the State Archaeologist. Where feasible, avoidance of the resource is required. Where not feasible, mitigation must include an effort to minimize project impacts on the resource consistent with the SHPO and State Archaeologist requirements.

Prior to construction, workers shall be trained about the need to avoid cultural properties, how to identify cultural properties, and procedures to follow if undocumented cultural properties, including gravesites, are found during construction. If human remains are encountered during construction, the Permittee shall immediately halt construction and promptly notify local law enforcement and the State Archaeologist. Construction at such location shall not proceed until authorized by local law enforcement or the State Archaeologist.

The Permittee shall install temporary fencing around Site 21BN003 to demark the 50-foot buffer area within the Collection line Corridor during construction and restoration activities, unless the SHPO has concurred that avoidance, fencing or a 50-foot buffer are not required or otherwise necessary during construction and restoration activities. Louise shall provide any SHPO correspondence regarding site 21BN003 at least 14 days prior to the pre-construction meeting.

# 4.3.22 Interference

If interference with radio or television, satellite, wireless internet, GPS-based agriculture navigation systems or other communication devices is caused by the presence or operation of the project, the Permittee shall take whatever action is feasible to restore or provide reception equivalent to reception levels in the immediate area just prior to the construction of the project.

## 4.3.23 Restoration

The Permittee shall restore the areas affected by construction of the solar facility to the condition that existed immediately before construction began to the extent possible. The time period to complete restoration may be no longer than 12 months after the completion of construction, unless otherwise negotiated with the affected landowner. Restoration shall be compatible with the safe operation, maintenance and inspection of the project. Within 60 days after completion of all restoration activities, the Permittee shall advise the Commission in writing of the completion of such activities.

### 4.3.24 Cleanup

All waste and scrap that is the product of construction shall be removed from the site and all premises on which construction activities were conducted and properly disposed of upon completion of each task. Personal litter, including bottles, cans, and paper from construction activities shall be removed on a daily basis.

### 4.3.25 Pollution and Hazardous Wastes

All appropriate precautions to protect against pollution of the environment shall be taken by the Permittee. The Permittee shall be responsible for compliance with all laws applicable to the generation, storage, transportation, clean up and disposal of all wastes generated during construction and operation of the facility.

### 4.3.26 Damages

The Permittee shall fairly restore or compensate landowners for damage to crops, fences, private roads and lanes, landscaping, drain tile, or other damages sustained during construction.

### 4.3.27 Public Safety

The Permittee shall provide educational materials to landowners adjacent to the site and, upon request, to interested persons about the project and any restrictions or dangers associated with the project. The Permittee shall also provide any necessary safety measures such as warning signs and gates for traffic control or to restrict public access. The Permittee shall submit the location of all underground facilities, as defined in Minn. Stat. § 216D.01, subd. 11, to Gopher State One Call following the completion of construction at the site.

## 4.3.28 Site Identification

The solar site shall be marked with a visible identification number and or street address.

### 4.4 Feeder Lines

A hybrid electrical collection system of aboveground and belowground conductors must be utilized to balance direct and indirect aesthetic impacts, electrical interference potential, bird collisions and electrocution, and soil impacts.

Feeder lines that carry power from an internal project interconnection point to the project substation or interconnection point on the electrical grid may be overhead or underground. Overhead and underground feeder lines that parallel public roads shall be placed within the public right-of-way or on private land immediately adjacent to the road. The Permittee shall obtain approval from the private landowner or government unit responsible for the affected right-of-way.

Feeder line locations shall be located in such a manner as to minimize interference with agricultural operations including, but not limited, to existing drainage patterns, drain tile, future tiling plans, and ditches. Safety shields shall be placed on all guy wires associated with overhead feeder lines. The Permittee shall submit the engineering drawings of all collector and feeder lines with the site plan pursuant to Section 8.3.

# 4.5 Other Requirements

# 4.5.1 Safety Codes and Design Requirements

The solar energy generating system and associated facilities shall be designed to meet or exceed all relevant local and state codes, Institute of Electrical and Electronics Engineers, Inc. (IEEE) standards, the National Electric Safety Code (NESC), and North American Electric Reliability Corporation (NERC) requirements. The Permittee shall report to the Commission on compliance with these standards upon request.

## 4.5.2 Other Permits and Regulations

The Permittee shall comply with all applicable state rules and statutes. The Permittee shall obtain all required permits for the project and comply with the conditions of those permits unless those permits conflict with or are preempted by federal or state permits and regulations. A list of the permits known to be required is included in the permit application. The Permittee shall submit a copy of such permits to the Commission upon request.

### 5 SPECIAL CONDITIONS

Special conditions shall take precedence over other conditions of this permit should there be a conflict.

# 5.1 Unanticipated Discoveries Plan

The Permittee shall submit an Unanticipated Discoveries Plan to the Tribal Historic Preservation Officers of the eleven federally recognized Tribal Nations that share geography within Minnesota and to the Commission 30 days prior to pre-construction and provide the Commission with an affidavit of service. The permittee shall also provide monthly summary reports on progress of the project to any Tribal Historic Preservation Officer if requested and include the request in the monthly summary report required in section 8.4.

# 5.2 Waterbody and Wetland Buffers

The Permittee shall retain 50-foot buffers around waterbodies, including wetlands, during construction. If that is not possible, then redundant (double) downgradient sediment controls must be utilized. This requirement applies to all surface waters, public or nonpublic. Buffers shall be included in the site plan pursuant to section 8.3.

## 5.3 Endangered Species Habitat

The Permittee shall coordinate with DNR on the location of prairie containing *Parthenium integrifolium* (wild quinine) along STH 56. Louise Solar will mark the area identified by DNR and shall include this area in the Site Plan required in section 8.3.

# 5.4 Wildlife-Friendly Erosion Control

<u>The Permittee shall use only "bio-netting" or "natural netting" types and mulch products without synthetic</u> (plastic) fiber additives.

# 5.5 Security Fencing

The security fence surrounding the facility shall be designed to minimize the visual impact of the project while maintaining compliance with the National Electric Safety Code. To ensure complete deer exclusion from the solar facility, the fence should be 10-foot high to meet DNR's Fencing Handbook For 10 ft Woven Wire Deer Exclusion Fence. The Permittee shall coordinate with the DNR to further refine the appropriate fence design, identify ways to preclude wildlife entanglement in the security fence, and to ensure adequate deer escape technology exists at the facility. The results of the coordination shall be submitted to the Commission with the site plan pursuant to Section 8.3.

# 5.6 MnDOT Conditions

The Permittee shall obtain all relevant permits or authorizations from road authorities relating to any electric collection system that may be proposed to be placed in a public road right-of-way. The Permittee shall obtain all relevant permits as they pertain to the state rail system and active rail crossings. Rail grade crossing safety shall be maintained at all times during construction, oversize/overweight hauling, and any other temporary use of active rail crossings. The Permittee shall adhere to MnDOT's Utility Accommodation Policy in areas where the project intersects state highway rights-of-way.

### 5.6.1 Access Roads

<u>The Permittee shall coordinate with MnDOT to develop access roads consistent with MnDOT's Utility</u> <u>Accommodation Policy. Results of the coordination effort shall be submitted to the Commission with the</u> <u>site plan pursuant to Section 8.3.</u>

# 5.6.2 Stormwater Runoff Calculations

<u>The permittee shall submit storm water runoff calculations, including a summary table, to MnDOT's</u> <u>District 6 Water Engineer to verify that the Louise Solar Project will not increase peak runoff rate to</u> <u>MnDOT right-of-way. Results of the coordination shall be submitted to the Commission 30 days prior to</u>

# 5.7 Shooting Star Trail

The permittee shall coordinate with the DNR to identify mitigation strategies to the Shooting Star Trail, including but not limited to detours, closures, or other impacts associated with construction of the project. Results of the coordination shall be submitted to the Commission 30 days prior to the preconstruction meeting and be included in the site plan pursuant to section 8.3.

# 5.8 Independent Monitor

Prior to any construction, the Permittees shall propose a scope of work and identify one independent third party agency monitor on behalf of the Department of Commerce. The scope of work shall be developed in consultation with and approved by the Department of Commerce. This third-party monitor will report directly to and will be under the control of the Department of Commerce with costs borne by the Permittee. The Permittee shall file with the Commission the scope of work 30 days prior to commencing construction and the name, address, email, phone number, and emergency phone number of the third-party monitor 14 days prior to commencing any construction or right-of-way preparation and upon any change that may occur during the construction of the project and restoration of the right-of-way.

# 6 DELAY IN CONSTRUCTION

If the Permittee has not commenced construction or improvement of the site within four years after the date of issuance of this permit the Permittee shall file a report on the failure to construct and the Commission shall consider suspension of the permit in accordance with Minn. R. 7850.4700.

# 7 COMPLAINT PROCEDURES

Prior to the start of construction, the Permittee shall submit to the Commission the procedures that will be used to receive and respond to complaints. The procedures shall be in accordance with the requirements of Minn. R. 7829.1500 or Minn. R. 7829.1700, and as set forth in the complaint procedures attached to this permit.

Upon request, the Permittee shall assist the Commission with the disposition of unresolved or longstanding complaints. This assistance shall include, but is not limited to, the submittal of complaint correspondence and complaint resolution efforts.

# 8 COMPLIANCE REQUIREMENTS

Failure to timely and properly make compliance filings required by this permit is a failure to comply with the conditions of this permit. Compliance filings must be electronically filed with the Commission.

# 8.1 Pre-Construction Meeting

Prior to the start of any construction, the Permittee shall participate in a pre-construction meeting with the Department of Commerce and Commission staff to review pre-construction filing requirements, scheduling, and to coordinate monitoring of construction and site restoration activities. Within 14 days following the pre-construction meeting, the Permittee shall file with the Commission, a summary of the topics reviewed and discussed and a list of attendees. The Permittee shall indicate in the filing the construction start date.

## 8.2 Pre-Operation Meeting

At least 14 days prior to commercial operation of the facility, the Permittee shall participate in a pre-operation meeting with the Department of Commerce and Commission staff to coordinate field monitoring of operation activities for the project. Within 14 days following the pre-operation meeting, the Permittee shall file with the Commission, a summary of the topics reviewed and discussed and a list of attendees.

### 8.3 Site Plan

At least 30 days prior to the pre-construction meeting, the Permittee shall provide the Commission, the Department of Commerce, and Mower County with a site plan that includes specifications and drawings for site preparation and grading; specifications and locations of photovoltaic panels and other structures to be constructed including all electrical equipment, pollution control equipment, fencing, roads, and other associated facilities; and procedures for cleanup and restoration. The documentation shall include maps depicting the site boundary and layout in relation to that approved by this permit.

The Permittee may not commence construction until the 30 days has expired or until the Commission has advised the Permittee in writing that it has completed its review of the documents and determined that the planned construction is consistent with this permit. If the Permittee intends to make any significant changes to its site plan or the specifications and drawings after submission to the Commission, the Permittee shall notify the Commission at least five days before implementing the changes. No changes shall be made that would be in violation of any of the terms of this permit.

### 8.4 Status Reports

The Permittee shall report to the Commission on progress during site construction. The Permittee need not report more frequently than monthly. Reports shall begin with the submittal of the site plan for the project and continue until completion of restoration. Reports shall describe construction activities and progress, and activities undertaken in compliance with this permit. Reports shall include text and photographs.

# 8.5 Labor Statistic Reporting

The Permittee shall file quarterly reports with the Commission within 45 days of the end of the quarter regarding construction workers that participated in the construction of the project. The reports shall (a) detail the Permittee's efforts and the site contractor's efforts to hire Minnesota workers, and (b) provide an account of: (i) the gross number of hours worked by or full-time equivalent workers who are Minnesota residents, as defined in Minn. Stat. § 290.01, subd. 7; (ii) the gross number of hours worked by or full-time equivalent workers who are residents of other states, but maintain a permanent residence within 150 miles of the project; and (iii) the total gross hours worked or total full-time equivalent workers. Permittee shall work with its contractor to determine the suitable reporting metric. The report may not include personally identifiable data.

# 8.6 In-Service Date

At least three days before the facility is to be placed into service, the Permittee shall notify the Commission of the date on which the facility will be placed into service and the date on which construction was completed.

# 8.7 As-Builts

Within 90 days after completion of construction, the Permittee shall submit copies of all final as-built plans and specifications developed during the project.

# 8.8 GPS Data

Within 90 days after completion of construction, the Permittee shall submit to the Commission, in the format requested by the Commission, geo-spatial information (e.g., ArcGIS compatible map files, GPS coordinates, associated database of characteristics) for all structures associated with the solar energy generating system.

# 8.9 Project Energy Production

The Permittee shall, by February 1st following each complete or partial year of project

operation, file a report with the Commission on the monthly energy production of the facility including:

- (a) the installed nameplate capacity of the permitted facility;
- (b) the total daily energy generated by the facility in MW hours;
- (c) the total monthly energy generated by the facility in MW hours;
- (d) the monthly capacity factor of the facility;
- (e) yearly energy production and capacity factor for the facility;
- (f) the average monthly and average annual solar strength gradient measured in kWh/m<sup>2</sup>/Day observed at the facility;
- (g) the operational status of the facility and any major outages, major repairs, or performance improvements occurring in the previous year; and
- (h) any other information reasonably requested by the Commission.

This information shall be considered public and must be filed electronically.

### 8.10 Emergency Response

The Permittee shall prepare an Emergency Response Plan in consultation with the emergency responders having jurisdiction over the facility prior to project construction. The Permittee shall submit a copy of the plan, along with any comments from emergency responders, to the Commission at least 14 days prior to the pre-construction meeting and a revised plan, if any, at least 14 days prior to the pre-operation meeting. The Permittee shall provide as a compliance filing confirmation that the Emergency Response Plan was provided to the emergency responders and Public Safety Answering Points (PSAP) with jurisdiction over the facility prior to commencement of construction. The Permittee shall obtain and register the facility address or other location indicators acceptable to the emergency responders and PSAP having jurisdiction over the facility.

### 8.11 Extraordinary Events

Within 24 hours of discovery of an occurrence, the Permittee shall notify the Commission of any extraordinary event. Extraordinary events include but shall not be limited to: fires, solar panel collapse, acts of sabotage, collector or feeder line failure, and injured worker or private

person. The Permittee shall, within 30 days of the occurrence, file a report with the Commission describing the cause of the occurrence and the steps taken to avoid future occurrences.

# 8.12 Wildlife Injuries and Fatalities

The Permittee shall report any wildlife injuries and fatalities to the Commission quarterly.

## 9 DECOMMISSIONING AND RESTORATION

## 9.1 Decommissioning Plan

The Permittee shall submit a decommissioning plan to the Commission at least fourteen 14 days prior to the pre-operation meeting and provide updates to the plan every five years thereafter. The plan shall provide information identifying all surety and financial securities established for decommissioning and site restoration. The decommissioning plan shall provide an itemized breakdown of costs of decommissioning all project components, which shall include labor and equipment. The plan shall identify cost estimates for the removal of solar panels, racks, underground collection cables, access roads, transformers, substations, and other project components. The plan may also include anticipated costs for the replacement of panels or repowering the project by upgrading equipment.

The Permittee shall also submit the decommissioning plan to the local unit of government having direct zoning authority over the area in which the project is located. The Permittee shall ensure that it carries out its obligations to provide for the resources necessary to fulfill its requirements to properly decommission the project at the appropriate time. The Commission may at any time request the Permittee to file a report with the Commission describing how the Permittee is fulfilling this obligation.

# 9.2 Site Restoration

Upon expiration of this permit or upon termination of operation of the project, the Permittee shall have the obligation to dismantle and remove from the site all solar panels, mounting steel posts and beams, inverters, transformers, overhead and underground cables and lines, foundations, buildings, and ancillary equipment. To the extent feasible, the Permittee shall restore and reclaim the site to pre-project conditions. Landowners may require the site be returned to agricultural production or may retain restored prairie vegetation, or other land uses as agreed to between the landowner and the Permittee. All access roads shall be removed unless written approval is given by the affected landowner requesting that one or more roads, or portions thereof, be retained. All such agreements between the Permittee and the affected landowner shall be submitted to the Commission prior to completion of restoration activities.

The site shall be restored in accordance with the requirements of this condition within 18 months of termination.

## 9.3 Abandoned Solar Installations

The Permittee shall advise the Commission of any solar facilities that are abandoned prior to termination of operation of the project. The project, or any equipment within the project, shall be considered abandoned after one year without energy production and the land restored pursuant to Section 9.2 unless a plan is submitted to and approved by the Commission outlining the steps and schedule for returning the project, or any equipment within the project, to service.

## 10 COMMISSION AUTHORITY AFTER PERMIT ISSUANCE

# 10.1 Final Boundaries

After completion of construction the Commission shall determine the need to adjust the final site boundaries required for the project. This permit may be modified, after notice and opportunity for hearing, to represent the actual site boundary required by the Permittee to operate the project authorized by this permit.

# 10.2 Expansion of Site Boundaries

No expansion of the site boundary described in this permit shall be authorized without the approval of the Commission. The Permittee may submit to the Commission a request for a change in the boundary of the site for the project. The Commission will respond to the requested change in accordance with applicable statutes and rules.

### 10.3 Periodic Review

The Commission shall initiate a review of this permit and the applicable conditions at least once every five years. The purpose of the periodic review is to allow the Commission, the Permittee, and other interested persons an opportunity to consider modifications in the conditions of this permit. No modification may be made except in accordance with applicable statutes and rules.

### 10.4 Modification of Conditions

After notice and opportunity for hearing this permit may be modified or amended for cause, including but not limited to the following:

- (a) violation of any condition in this permit;
- (b) endangerment of human health or the environment by operation of the project; or
- (c) existence of other grounds established by rule.

### **10.5** More Stringent Rules

The issuance of this permit does not prevent the future adoption by the Commission of rules or orders more stringent than those now in existence and does not prevent the enforcement of these more stringent rules and orders against the Permittee.

## 10.6 Right of Entry

The Permittee shall allow Commission designated representatives to perform the following, upon reasonable notice, upon presentation of credentials and at all times in compliance with the Permittee's site safety standards:

- (a) To enter upon the facilities easement of the property for the purpose of obtaining information, examining records, and conducting surveys or investigations.
- (b) To bring such equipment upon the facilities easement of the property as is necessary to conduct such surveys and investigations.
- (c) To sample and monitor upon the facilities easement of the property.
- (d) To examine and copy any documents pertaining to compliance with the conditions of this Permit.

### **11 PERMIT AMENDMENT**

This permit may be amended at any time by the Commission. Any person may request an amendment of the conditions of this permit by submitting a request to the Commission in writing describing the amendment sought and the reasons for the amendment. The Commission will mail notice of receipt of the request to the Permittee. The Commission may amend the conditions after affording the Permittee and interested persons such process as is required.

# 12 TRANSFER OF PERMIT

The Permittee may request at any time that the Commission transfer this permit to another person or entity. The Permittee shall provide the name and description of the person or entity

to whom the permit is requested to be transferred, the reasons for the transfer, a description of the facilities affected, and the proposed effective date of the transfer. The person to whom the permit is to be transferred shall provide the Commission with such information as the Commission shall require to determine whether the new Permittee can comply with the conditions of the permit. The Commission may authorize transfer of the permit after affording the Permittee, the new Permittee, and interested persons such process as is required.

## 13 REVOCATION OR SUSPENSION OF THE PERMIT

The Commission may initiate action to revoke or suspend this permit at any time. The Commission shall act in accordance with the requirements of Minn. R. 7850.5100, to revoke or suspend the permit.

## 14 EXPIRATION DATE

This permit shall expire 30 years after the date this permit was approved and adopted.

ATTACHMENT 1 Complaint Handling Procedures for Permitted Energy Facilities

## MINNESOTA PUBLIC UTILITIES COMMISSION COMPLAINT HANDLING PROCEDURES FOR PERMITTED ENERGY FACILITIES

### A. Purpose

To establish a uniform and timely method of reporting and resolving complaints received by the permittee concerning permit conditions for site or route preparation, construction, cleanup, restoration, operation, and maintenance.

## B. Scope

This document describes complaint reporting procedures and frequency.

# C. Applicability

The procedures shall be used for all complaints received by the permittee and all complaints received by the Minnesota Public Utilities Commission (Commission) under Minn. R. 7829.1500 or Minn. R. 7829.1700 relevant to this permit.

### D. Definitions

**Complaint:** A verbal or written statement presented to the permittee by a person expressing dissatisfaction or concern regarding site or route preparation, cleanup or restoration, or other permit conditions. Complaints do not include requests, inquiries, questions or general comments.

**Substantial Complaint:** A written complaint alleging a violation of a specific permit condition that, if substantiated, could result in permit modification or suspension pursuant to the applicable regulations.

**Unresolved Complaint:** A complaint which, despite the good faith efforts of the permittee and a person, remains unresolved or unsatisfactorily resolved to one or both of the parties.

**Person:** An individual, partnership, joint venture, private or public corporation, association, firm, public service company, cooperative, political subdivision, municipal corporation, government agency, public utility district, or any other entity, public or private; however organized.

## E. Complaint Documentation and Processing

- The permittee shall designate a representative responsible for filing complaints to the Commission's eDocket system. This person's name, phone number and email address shall accompany all complaint submittals. The name and contact information for the representative shall be kept current in eDockets.
- 2. A person presenting the complaint should, to the extent possible, include the following information in their communications:
  - a. name, address, phone number, and email address;
  - b. initial date of the complaint;
  - c. tract, parcel number, or address of the complaint;
  - d. a summary of the complaint; and
  - e. whether the complaint relates to a permit violation, a construction practice issue, or other type of complaint.
- 3. The permittee shall document all complaints by maintaining a record of all applicable information concerning the complaint, including the following:
  - a. docket number and project name;
  - b. name of complainant, address, phone number and email address;
  - c. precise description of property or parcel number;
  - d. name of permittee representative receiving complaint and date of receipt;
  - e. nature of complaint and the applicable permit condition(s);
  - f. summary of activities undertaken to resolve the complaint; and
  - g. a statement on the final disposition of the complaint.

### F. Reporting Requirements

The permittee shall commence complaint reporting at the beginning of project construction and continue through the term of the permit, unless otherwise required below. The permittee shall report all complaints to the Commission according to the following schedule:

**Immediate Reports:** All substantial complaints shall be reported to the Commission the same day received, or on the following working day for complaints received after working hours. Such reports are to be directed to the Commission's Public Advisor at 1-800-657-3782 (voice messages are acceptable) or publicadvisor.puc@state.mn.us. For e-mail reporting, the email

subject line should read "PUC EFP Complaint" and include the appropriate project docket number.

**Monthly Reports:** During project construction, restoration, and operation, a summary of all complaints, including substantial complaints received or resolved during the preceding month, shall be filed by the 15th of each month to Will Seuffert, Executive Secretary, Public Utilities Commission, using the eDockets system. The eDockets system is located at: https://www.edockets.state.mn.us/EFiling/home.jsp. If no complaints were received during the preceding month, the permittee shall file a summary indicating that no complaints were received.

If a project has submitted twelve consecutive months of complaint reports with no complaints, monthly reports can terminate by a letter to eDockets notifying the Commission of such action. If a substantial complaint is received (by the company or the Commission) following termination of the monthly complaint report, as noted above, the monthly reporting should commence for a period of one year following the most recent complaint or upon resolution of all pending complaints.

If a permittee is found to be in violation of this section, the Commission may reinstate monthly complaint reporting for the remaining permit term or enact some other commensurate requirement via notification by the Executive Secretary or some other action as decided by the Commission.

# G. Complaints Received by the Commission

Complaints received directly by the Commission from aggrieved persons regarding the permit or issues related to site or route preparation, construction, cleanup, restoration, or operation and maintenance will be promptly sent to the permittee.

The permittee shall notify the Commission when the issue has been resolved. The permittee will add the complaint to the monthly reports of all complaints. If the permittee is unable to find resolution, the Commission will use the process outlined in the Unresolved Complaints Section to process the issue.

# H. Commission Process for Unresolved Complaints

Complaints raising substantial and unresolved permit issues will be investigated by the Commission. Staff will notify the permittee and appropriate persons if it determines that the

complaint is a substantial complaint. With respect to such complaints, the permittee and complainant shall be required to submit a written summary of the complaint and its current position on the issues to the Commission. Staff will set a deadline for comments. As necessary, the complaint will be presented to the Commission for consideration.

### I. Permittee Contacts for Complaints and Complaint Reporting

Complaints may be filed by mail or email to the permittee's designated complaint representative, or to the Commission's Public Advisor at 1-800-657-3782 or publicadvisor.puc@state.mn.us. The name and contact information for the permittee's designated complaint representative shall be kept current in the Commission's eDocket system.

ATTACHMENT 2 Compliance Filing Procedures for Permitted Energy Facilities

## MINNESOTA PUBLIC UTILITIES COMMISSION COMPLIANCE FILING PROCEDURE FOR PERMITTED ENERGY FACILITIES

### A. Purpose

To establish a uniform and timely method of submitting information required by Commission energy facility permits.

### B. Scope and Applicability

This procedure encompasses all known compliance filings required by permit.

### C. Definitions

**Compliance Filing:** A filing of information to the Commission, where the information is required by a Commission site or route permit.

### D. Responsibilities

 The permittee shall file all compliance filings with Will Seuffert, Executive Secretary, Public Utilities Commission, through the eDockets system. The eDockets system is located at: https://www.edockets.state.mn.us/EFiling/home.jsp

General instructions are provided on the eDockets website. Permittees must register on the website to file documents.

- 2. All filings must have a cover sheet that includes:
  - a. Date
  - b. Name of submitter/permittee
  - c. Type of permit (site or route)
  - d. Project location
  - e. Project docket number
  - f. Permit section under which the filing is made
  - g. Short description of the filing

 Filings that are graphic intensive (e.g., maps, engineered drawings) must, in addition to being electronically filed, be submitted as paper copies and on CD. Paper copies and CDs should be sent to: 1) Will Seuffert, Executive Secretary, Minnesota Public Utilities Commission, 121 7th Place East, Suite 350, St. Paul, MN 55101-2147, and 2) Department of Commerce, Energy Environmental Review and Analysis, 85 7th Place East, Suite 500, St. Paul, MN 55101-2198.

The Commission may request a paper copy of any electronically filed document.

### PERMIT COMPLIANCE FILINGS<sup>1</sup>

## PERMITTEE: Louise Solar, LLC PERMIT TYPE: Solar Energy Generating System Site Permit PROJECT LOCATION: Mower County, Minnesota PUC DOCKET NUMBER: **IP-7039/WS-20-647**

Filing Number	Permit Section	Description of Compliance Filing	Due Date
	4.1	Permit Distribution	30 days after permit issuance
	4.3.1	Field Representative	14 days prior to commencing construction
	4.3.2	Site Manager	14 days prior to commercial operation
	4.3.6	Prairie Protection and Management Plan	30 days prior to submitting site plan, if required
	4.3.8	Beneficial Habitat	As required by BWSR
	4.3.9	Vegetation Management Plan	14 days prior to pre- construction meeting
	4.3.11	Invasive Species Plan	30 days prior to pre- construction meeting
	4.3.14	SHPO Correspondence Site 21BN003	14 days prior to pre- construction meeting
	4.3.16	Site Restoration Report	60 days after completion of all restoration activities

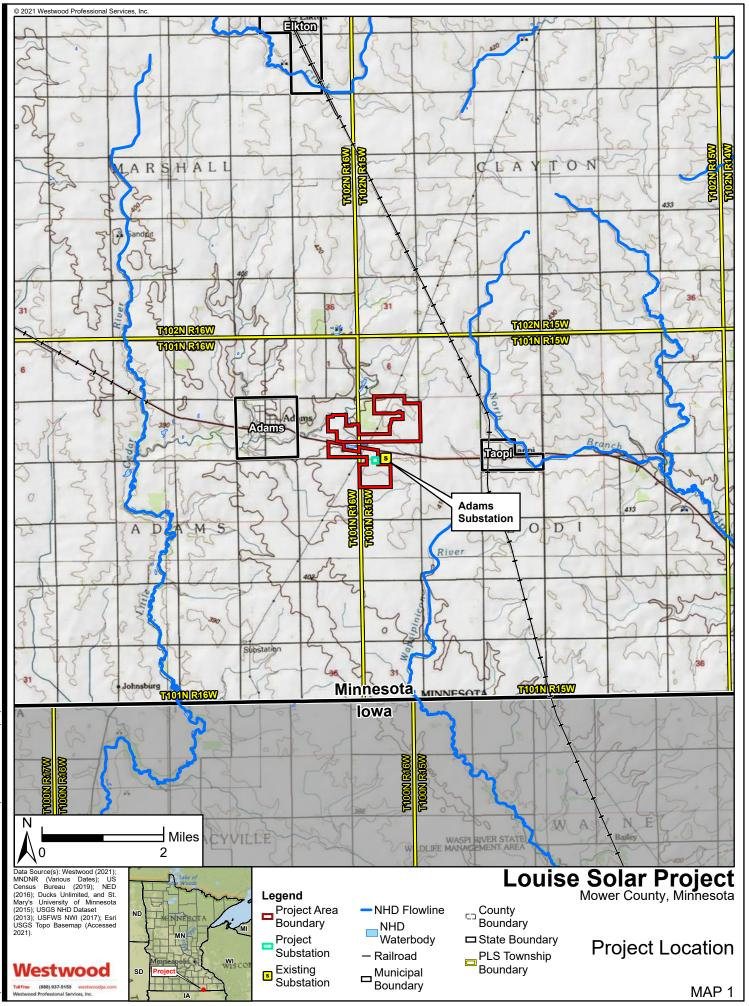
<sup>&</sup>lt;sup>1</sup> This compilation of permit compliance filings is provided for the convenience of the permittee and the Commission. It is not a substitute for the permit; the language of the permit controls.

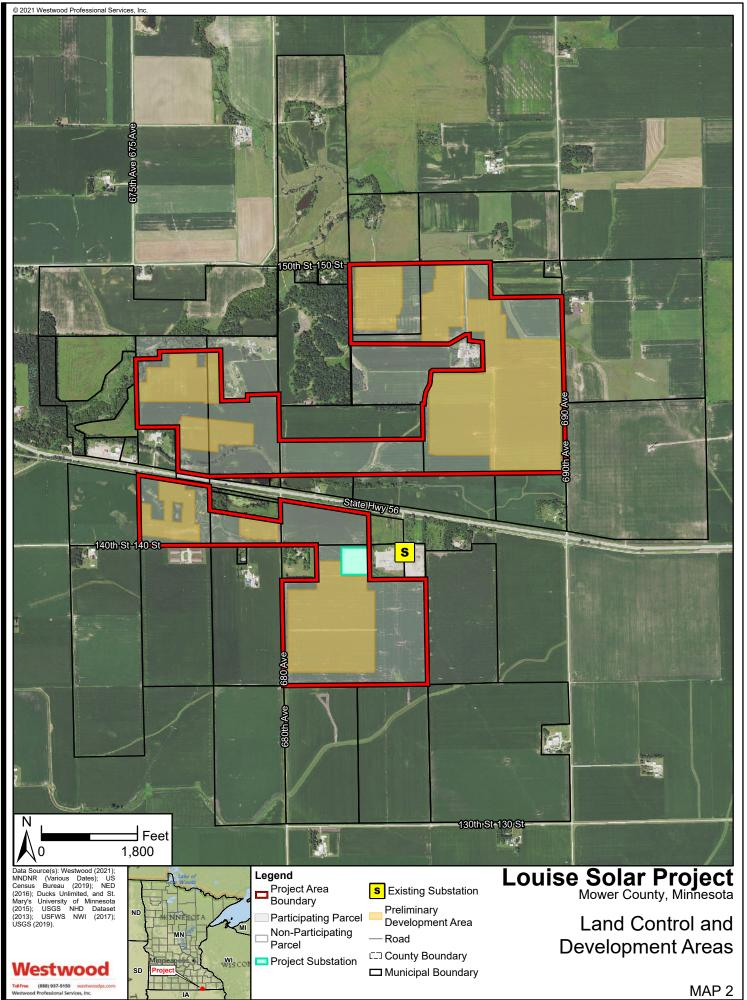
Filing Number	Permit Section	Description of Compliance Filing	Due Date
	4.4	Feeder and Collector Line Engineered Drawings	14 days prior to pre- construction meeting
	5.1	Unanticipated Discoveries Plan	30 days prior to pre- construction meeting and monthly reports upon request
	5.2	Waterbodies and Wetland Buffers	30 days prior to pre- construction meeting
	5.3	Endangered Species Habitat	30 days prior to pre- construction meeting
	5.5	Security Fencing	30 days prior to pre- construction meeting
	5.6.1	Access Roads	30 days prior to pre- construction meeting
	5.6.2	Stormwater Run-off Calculations	30 days prior to pre- construction meeting
	5.7	Shooting Star Recreational Trail	30 days prior to pre- construction meeting
	5.8	Independent Monitor	30 days prior to commencement of construction
	6	Failure to Construct	Four years after permit issuance, as necessary
	7	Complaint Procedures	Prior to commencing construction
	8.1	Pre-Construction Meeting Summary	14 days after pre- operationmeeting

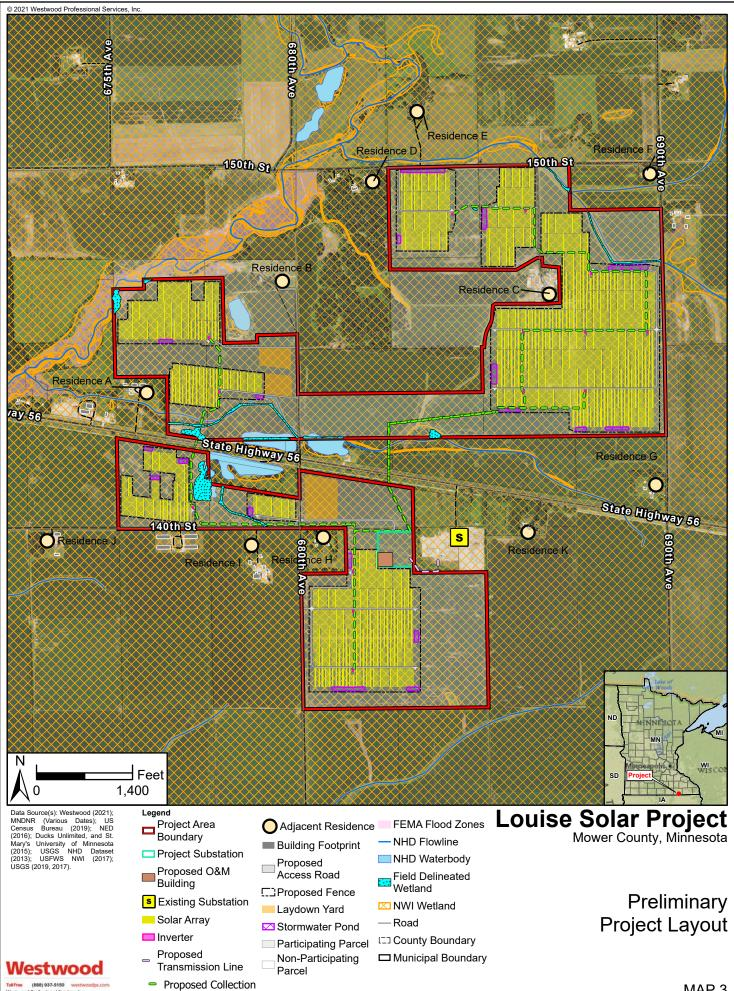
Filing Number	Permit Section	Description of Compliance Filing	Due Date
	8.2	Pre-Operation Meeting Summary	14 days after pre-operation meeting
	8.3	Site Plan	30 days prior to pre- construction meeting
	8.3	Changes to Site Plan after Authorization	Five days prior to implementing changes
	8.4	Status Reports	Monthly
	8.5	Labor Statistic Reporting	Quarterly
	8.6	Notice of Operation and Completion of Construction	Three days prior to commercial operation
	8.7	As-Builts	90 days after constructionis complete
	8.8	GPS Data	90 days after constructionis complete
	8.9	Energy Production	Yearly on February 1st
	8.10	Emergency Response Plan	14 days prior to pre- construction meeting
	8.11	Extraordinary Events	Notification within 24 hours of discovery and report 30 days after occurrence
	8.12	Wildlife Injuries and Fatalities	Quarterly
	9.1	Decommissioning Plan	14 days prior to pre- operation meeting

Filing Number	Permit Section	Description of Compliance Filing	Due Date
	9.2		Within 18 months ofproject termination
	Complaint Reporting	Monthly Complaint Reports	Attachment 1 to Site Permit
	Complaint Reporting	Immediate Complaint Reports	Attachment 1 to Site Permit

ATTACHMENT 3 Site Maps







MAP 3

