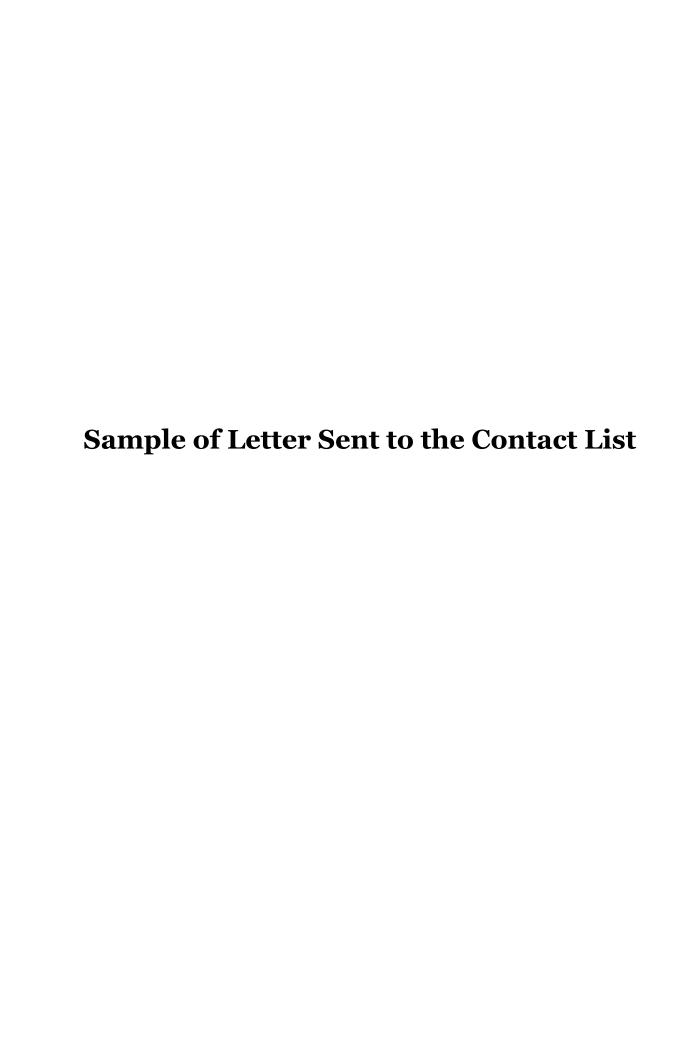
# APPENDIX G: Tribal Coordination

### Tribe Contact List Lake Wilson Solar Project Murray County, MN

Name	Title	Agency		Address		City	Stat e	Zip	Email	Telephone
Tribes:										
Cheyanne St. John	ТНРО	Lower Sioux Indian Community	Tribal Historic Preservation Office	39527 Highway 1		Morton	MN	56270	Cheyanne.stjohn@lowersioux.com	
Samantha Odegard	THPO Officer	Upper Sioux Community	Tribal Historic Preservation Office	PO Box 147		Granite Falls	MN	56241	samanthao@uppersiouxcommunity- nsn.gov	
Noah White	ТНРО	Prairie Island Indian Community	Tribal Historic Preservation Office	5636 Sturgeon Lake Road		Welch	MN	55089	noah.white@piic.org	
Leonard Wabasha	Tribal Administrator	Shakopee Mdewakanton Sioux Community		2330 Sioux Trail NW		Prior Lake	MN	55372	culturalresources@shakopeedakota.org leonard.wabasha@shakopeedakota.org	
Jaylen Strong	ТНРО	Bois Forte Band of Chippewa	Tribal Historic Preservation Office	5344 Lake Shore Drive	PO Box 16	Nett Lake	MN	55772	jaylen.strong@boisforte-nsn.gov	218-753- 6017
Jill Hoppe	ТНРО	Fond du Lac Band of Lake Superior Chippewa Indians	Tribal Historic Preservation Office	1720 Big Lake Road		Cloquet	MN	55720	jillhoppe@fdlrez.com	
Mary Ann Gagnon	ТНРО	Grand Portage Band of Lake Superior Chippewa	Tribal Historic Preservation Office	PO Box 428		Grand Portage	MN	55605	maryanng@grandportage.com	
Amy Burnette	ТНРО	Leech Lake Band of Ojibwe	Tribal Historic Preservation Office	115 6 <sup>th</sup> Street NW	Suite E	Cass Lake	MN	56633	amy.burnette@llojibwe.net	
Terry Kemper	ТНРО	Mille Lacs Band of Ojibwe Indians	Tribal Historic Preservation Office	43408 Oodena Drive		Onamia	MN	56349	terry.kemper@millelacsband.com	320-532- 4181 x7780
Kade Ferris	THPO/Tribal Archaeologist	Red Lake Nation		PO Box 274		Red Lake	MN	56671	kade.ferris@redlakenation.org	
Jaime Arsenault	ТНРО	White Earth Nation	Tribal Historic Preservation Office	PO Box 418		White Earth	MN	56591	Jaime.arsenault@whiteearth-nsn.gov	
Melissa Cerda	Cultural Resources Specialist	Minnesota Indian Affairs Council		161 St. Anthony Avenue	Suite 919	St. Paul	MN	55103	Melissa.cerda@state.mn.us  https://mn.gov/indianaffairs/thpo.html	





#### **VIA US MAIL AND EMAIL**

November 5, 2021

Jaylen Strong
Bois Forte Band of Chippewa
Tribal Historic Preservation Office
5344 Lake Shore Drive
PO Box 16
Nett Lake, MN 55772
jaylen.strong@boisforte-nsn.gov

RE: Request for Comments on Lake Wilson Solar Energy Project in Murray Co, MN

### Dear Jaylen Strong:

On behalf of Lake Wilson Solar Energy LLC (Lake Wilson Solar), Invenergy LLC is gathering information and requesting agency comments for the proposed Lake Wilson Solar Project (Project) in Murray County, Minnesota (**Figure 1**). The purpose of this letter is to inform you of the proposed Project, request comments or questions from you regarding the Project, seek your input concerning permits or approvals that may be required, and identify other interests you may have in the Project Area (herein described) or surrounding vicinity.

The Project is located southeast of the City of Lake Wilson in Sections 13 and 24, T106N, R43W (Chanarambie Township) and Sections 15, 16, 17, 19, 20, 21, 22, 27 and 30, T106N, R42W (Leeds Township), Murray County, Minnesota (Project Area). A map of the Project site location and boundary is enclosed for your reference (**Figure 1**). The Project Area consists of approximately 3,318 acres. The proposed footprint of the Project is approximately 1,581 acres. Land use within the Project Area is currently row-crop agriculture.

The Project has a proposed nameplate solar energy generation capacity of up to 150 megawatts (MW) alternating current (AC) and includes an approximately two hundred fifty (250) foot long 115 kilovolt (kV) transmission line that will connect the Project substation to a new Northern States Power Company switchyard. The point if interconnection is an existing transmission line that crosses through the Project Area. The Project also includes a 50 MW/200 Megawatt hour (MWh) battery energy storage system (BESS).

The proposed Project facilities include:

- Solar modules, inverters, and racking;
- On-site electrical collection lines;
- A Project substation;
- A step-up power transformer;
- A switchyard, to be permitted, constructed, and operated by Northern States Power Company;
- An overhead transmission line (gen-tie);
- Battery Energy Storage System (BESS);
- Fencing;
- Access roads;

## Invenergy

- An Operations and Maintenance (O&M) building; and
- Ancillary equipment and buildings as necessary.

The proposed Project solar array layout, other facility locations and engineering design/layout have not been finalized at this time. Foundations for the solar arrays will likely be driven steel piles. Fencing will consist of an appropriately sized fence material and equipped with security gates as needed. Gates will be secured with lock boxes.

Access will be controlled by Lake Wilson Solar with access provided to local emergency response officials as needed. Access roads will be installed as necessary to allow access to Project facilities for O&M of the Project. Access road construction typically includes stripping the surface vegetation root zone for the width of the road and placing compacted aggregate over the stabilized subgrade. Mechanical stabilization, such as geotextile reinforcement, may also be employed on top of compacted subgrade before aggregate placement.

The O&M building, Project substation, BESS and step-up transformer are currently planned to be located near one another in the central portion of the Project Area. The Project switchyard is currently planned to be located directly adjacent to the Project Substation and the existing transmission line with which the Project will connect to the grid. The electrical collection lines between the solar arrays/inverters and Project substation will be 34.5 kV and may be installed aboveground or direct buried in a trench at a reasonable and standard industry practice depth. Directional boring may be used to install collectors at some portions of the Project. An approximately 250 foot 115kV overhead electrical transmission (gen-tie) line will be installed between the Project substation and the switchyard.

Lake Wilson Solar will seek a Site Permit (SP), and a Certificate of Need (CN) from the Minnesota Public Utilities Commission (PUC) for the Project. Lake Wilson Solar plans to submit the SP and CN applications to the PUC in December 2021 or January 2022. Construction of the Project is anticipated to begin after issuance of the SP and CN which would likely be in the Spring of 2023. Lake Wilson Solar plans to construct the Project on a schedule that facilitates an in-service date in 2024.

We welcome any comments your agency may have at this time and throughout the PUC SP and CN application processes. Please provide comments within 30 days of receipt of this letter. Any written comments provided in response to this letter will be incorporated into the PUC's review of the SP Application.

If you require further information or have questions regarding this matter, please contact me by phone at (918) 237-6417 or email at <a href="mailto:mcrowl@invenergy.com">mcrowl@invenergy.com</a> and/or Joe Sedarski at <a href="mailto:joe.sedarski@westwoodps.com">joe.sedarski@westwoodps.com</a>.

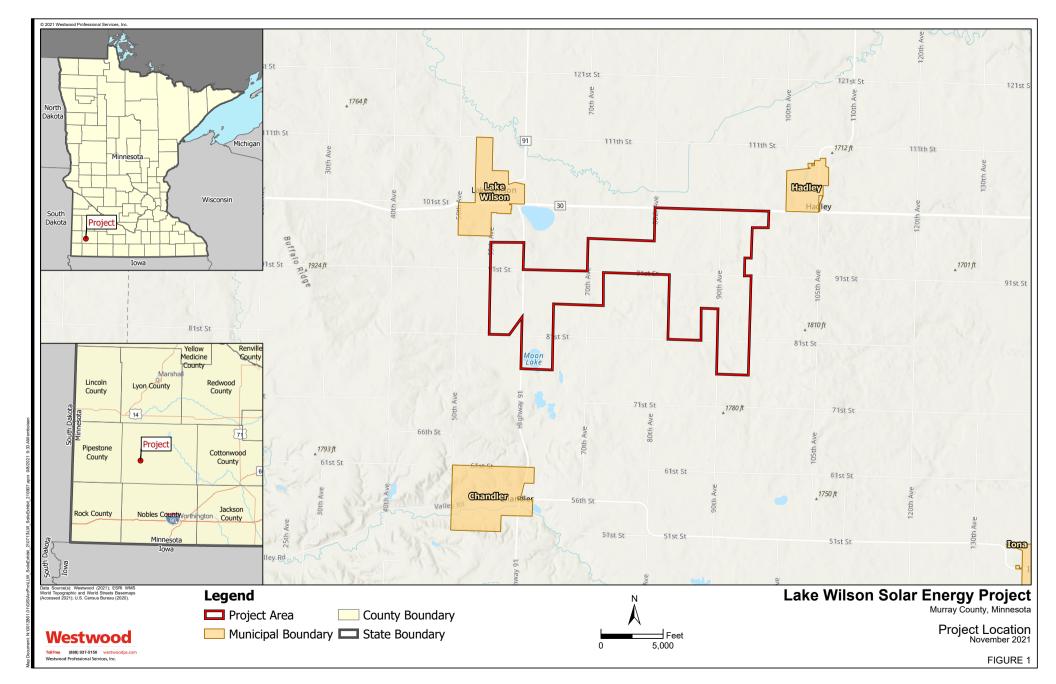
Sincerely,

**Invenergy LLC** 

Mark D. Crowl

Manager, Renewable Development

Enc. Figure 1 Project Location - Lake Wilson Solar Energy Project




# Responses Received - 2021

No responses to this letter were received from any of the Tribes contacted.

### Tribe Contact List Lake Wilson Solar Project Murray County, MN

Name	Title	Agency		Address		City	Stat e	Zip	Email	Telephone
Tribes:										
Cheyanne St. John	ТНРО	Lower Sioux Indian Community	Tribal Historic Preservation Office	39527 Highway 1		Morton	MN	56270	Cheyanne.stjohn@lowersioux.com	
Samantha Odegard	THPO Officer	Upper Sioux Community	Tribal Historic Preservation Office	PO Box 147		Granite Falls	MN	56241	samanthao@uppersiouxcommunity- nsn.gov	
Noah White	ТНРО	Prairie Island Indian Community	Tribal Historic Preservation Office	5636 Sturgeon Lake Road		Welch	MN	55089	noah.white@piic.org	
Leonard Wabasha	Tribal Administrator	Shakopee Mdewakanton Sioux Community		2330 Sioux Trail NW		Prior Lake	MN	55372	culturalresources@shakopeedakota.org leonard.wabasha@shakopeedakota.org	
Jaylen Strong	ТНРО	Bois Forte Band of Chippewa	Tribal Historic Preservation Office	5344 Lake Shore Drive	PO Box 16	Nett Lake	MN	55772	jaylen.strong@boisforte-nsn.gov	218-753- 6017
Jill Hoppe	ТНРО	Fond du Lac Band of Lake Superior Chippewa Indians	Tribal Historic Preservation Office	1720 Big Lake Road		Cloquet	MN	55720	jillhoppe@fdlrez.com	
Mary Ann Gagnon	ТНРО	Grand Portage Band of Lake Superior Chippewa	Tribal Historic Preservation Office	PO Box 428		Grand Portage	MN	55605	maryanng@grandportage.com	
Amy Burnette	ТНРО	Leech Lake Band of Ojibwe	Tribal Historic Preservation Office	115 6 <sup>th</sup> Street NW	Suite E	Cass Lake	MN	56633	amy.burnette@llojibwe.net	
Terry Kemper	ТНРО	Mille Lacs Band of Ojibwe Indians	Tribal Historic Preservation Office	43408 Oodena Drive		Onamia	MN	56349	terry.kemper@millelacsband.com	320-532- 4181 x7780
Kade Ferris	THPO/Tribal Archaeologist	Red Lake Nation		PO Box 274		Red Lake	MN	56671	kade.ferris@redlakenation.org	
Jaime Arsenault	ТНРО	White Earth Nation	Tribal Historic Preservation Office	PO Box 418		White Earth	MN	56591	Jaime.arsenault@whiteearth-nsn.gov	
Melissa Cerda	Cultural Resources Specialist	Minnesota Indian Affairs Council		161 St. Anthony Avenue	Suite 919	St. Paul	MN	55103	Melissa.cerda@state.mn.us https://mn.gov/indianaffairs/thpo.html	



## Invenergy

July 29, 2022

Jaylen Strong
Bois Forte Band of Chippewa
Tribal Historic Preservation Office
5344 Lake Shore Drive
PO Box 16
Nett Lake, MN 55772
jaylen.strong@boisforte-nsn.gov

RE: Request for Comments on Lake Wilson Solar Energy Project in Murray Co, MN

### Dear Jaylen Strong:

On behalf of Lake Wilson Solar Energy LLC (Lake Wilson Solar), Invenergy LLC is gathering information and requesting agency comments for the proposed Lake Wilson Solar Project (Project) in Murray County, Minnesota (**Figure 1**). The purpose of this letter is to inform you of the proposed Project, request comments or questions from you regarding the Project, seek your input concerning permits or approvals that may be required, and identify other interests you may have within or near the Project area.

Lake Wilson Solar contracted Westwood Professional Services, Inc. (Westwood) of Minnetonka, Minnesota to conduct a Phase I Archeological Survey in November 2021 for the proposed Project. The Project will be comprised of 150-megawatt (MW) solar energy generation and related facilities. At this time, the Project is being conducted at a state-level review due to anticipated requirements of the Minnesota Public Utilities Commission (PUC) as part of the Site Permit (SP) Application process as required under the Power Plant Siting Act (Minnesota Statutes Chapter 216E). The Project area consists of approximately 2,677 acres. The proposed footprint of the Project is approximately 1,581 acres. Land use within the Project area is currently row-crop agriculture.

On September 15 and 16, 2021, Westwood Cultural Resources Manager Ryan Grohnke examined files maintained by the Office of the State Archaeologist (OSA) and the Minnesota State Historic Preservation Office (SHPO). Review of information from these offices included an examination of site maps, archaeological site forms, burial files, historic structure inventories, and survey reports for the Project area and surrounding one-mile buffer. No previously recorded resources were found to be present in the area examined.

Fieldwork was carried out by Westwood Principal Investigator Rigden Glaab and Archaeological Technicians Brian Joby Hunt, Ryan Steeves, Lindsay Schwartzkopf, and Daniel Schneider between November 16 and November 19, 2021. No cultural resources were identified within the Project Area of Potential Effect (APE) by Westwood archaeologists during the Phase I Survey. The Project APE consisted of the 2021 proposed Project footprint of 1,574 acres. Additional surveys for new portions of the Project Area are planned for the fall of 2022.

Although an archaeological survey was completed, the possibility of unidentified resources remains. If unrecorded archaeological sites are discovered during construction, all ground-disturbing activities in the area will stop and archaeologists at Westwood will be contacted. Further, if human remains are encountered during construction activities, all ground disturbing activity will cease and local law enforcement will be notified.

## Invenergy

We welcome any comments may have at this time and throughout the PUC SP and Certificate of Need application processes. Please provide comments within 30 days of receipt of this letter. Any written comments provided in response to this letter will be incorporated into the PUC's review of the SP Application.

If you require further information or have questions regarding this matter, please contact me by phone at (312) 508-8743 or email at <a href="mailto:mmonterrosa@@invenergy.com">mmonterrosa@@invenergy.com</a> and/or Matthew Vollbrecht at (320) 229-2311 or email at <a href="matthew.vollbrecht@westwoodps.com">matthew.vollbrecht@westwoodps.com</a>.

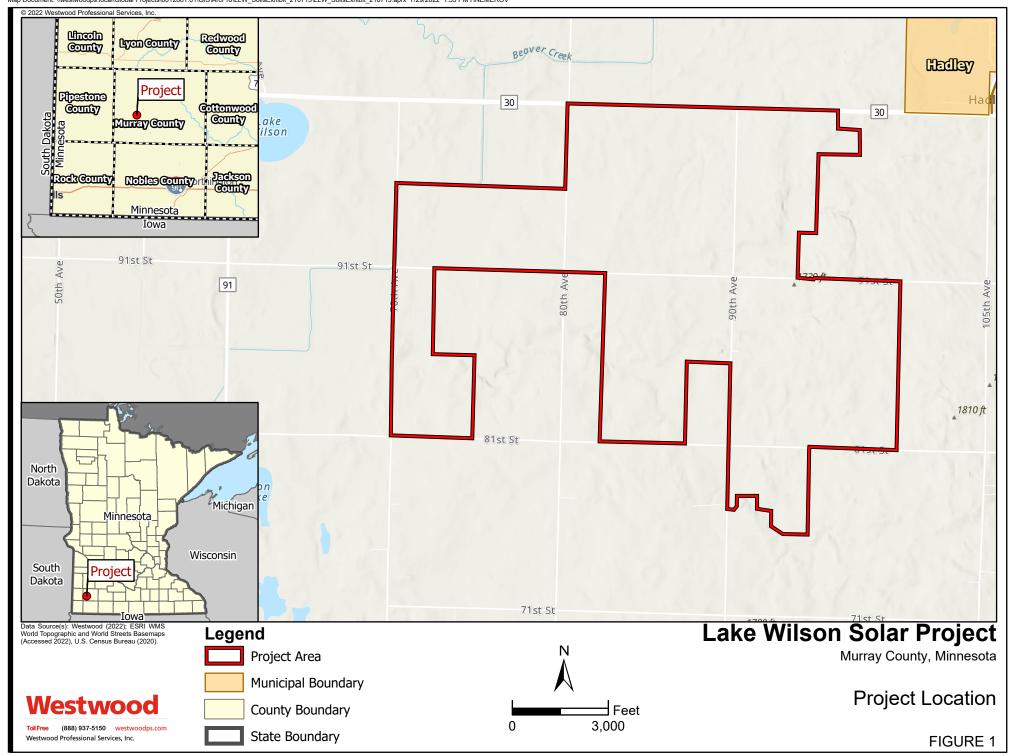
Sincerely,

**Invenergy LLC** 

Monica Monterrosa

Director, Renewable Development

Enc. Figure 1 Project Area - Lake Wilson Solar Energy Project



# Responses Received – 2022

From: Leonard Wabasha (TO) <leonard.wabasha@shakopeedakota.org>

Sent: Tuesday, August 9, 2022 12:50 PM

**To:** Monterrosa, Monica

**Subject:** [EXTERNAL] Lake Wilson Solar Project Murray County

### Dear Monica Monterrosa

Thank you for your letter dated July 29, 2022, regarding the proposed Lake Wilson Solar Energy project in Murray County Minnesota.

As your desktop research has indicated no previously recorded sites in the project APE, I have no Concerns. In the event of an inadvertent discovery please contact local Law Enforcement (as stated in your correspondence) along with the State Archaeologists Office and my office at this email address.

Also, my mailing address is:

2300 Tiwahe Circle Shakopee Minnesota 55379

Again, Thank You for the opportunity to consult, Have a Great Day!!

### Respectfully,



#### **LEONARD WABASHA**

Director of Cultural Resources • Cultural Resources Shakopee Mdewakanton Sioux Community d: 952.496.6120 shakopeedakota.org Leonard.Wabasha@shakopeedakota.org

The Shakopee Mdewakanton Sioux Community is a federally recognized, sovereign Indian tribe located southwest of Minneapolis/St. Paul. With a focus on being a good neighbor, good steward of the earth, and good employer, the SMSC is committed to charitable donations, community partnerships, a healthy environment, and a strong economy.

The information contained in this message is confidential. If you are not the intended recipient, dissemination or copying of this information is prohibited.

If you have received this communication in error, please notify the sender and delete the message from your system. Thank you!