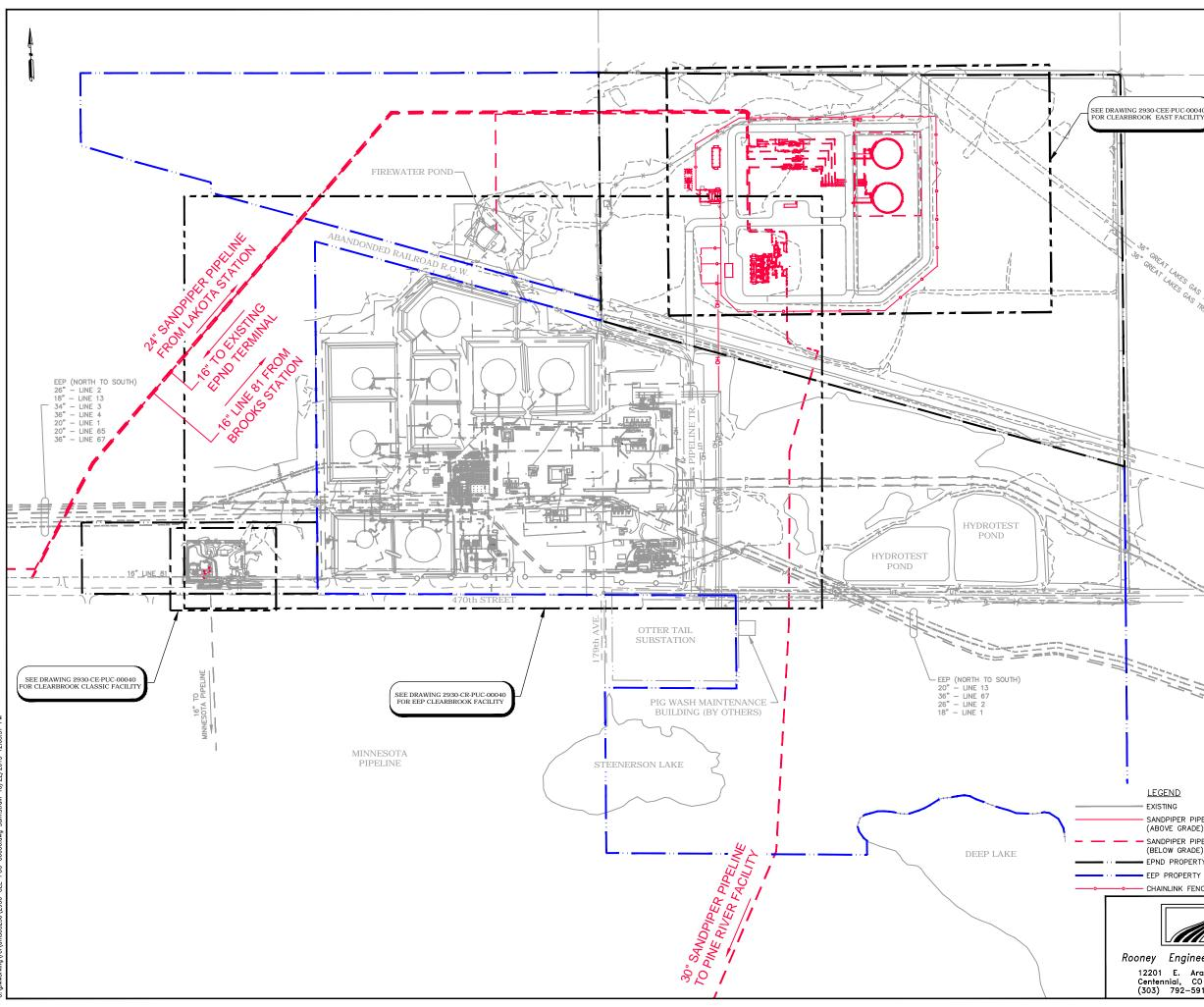
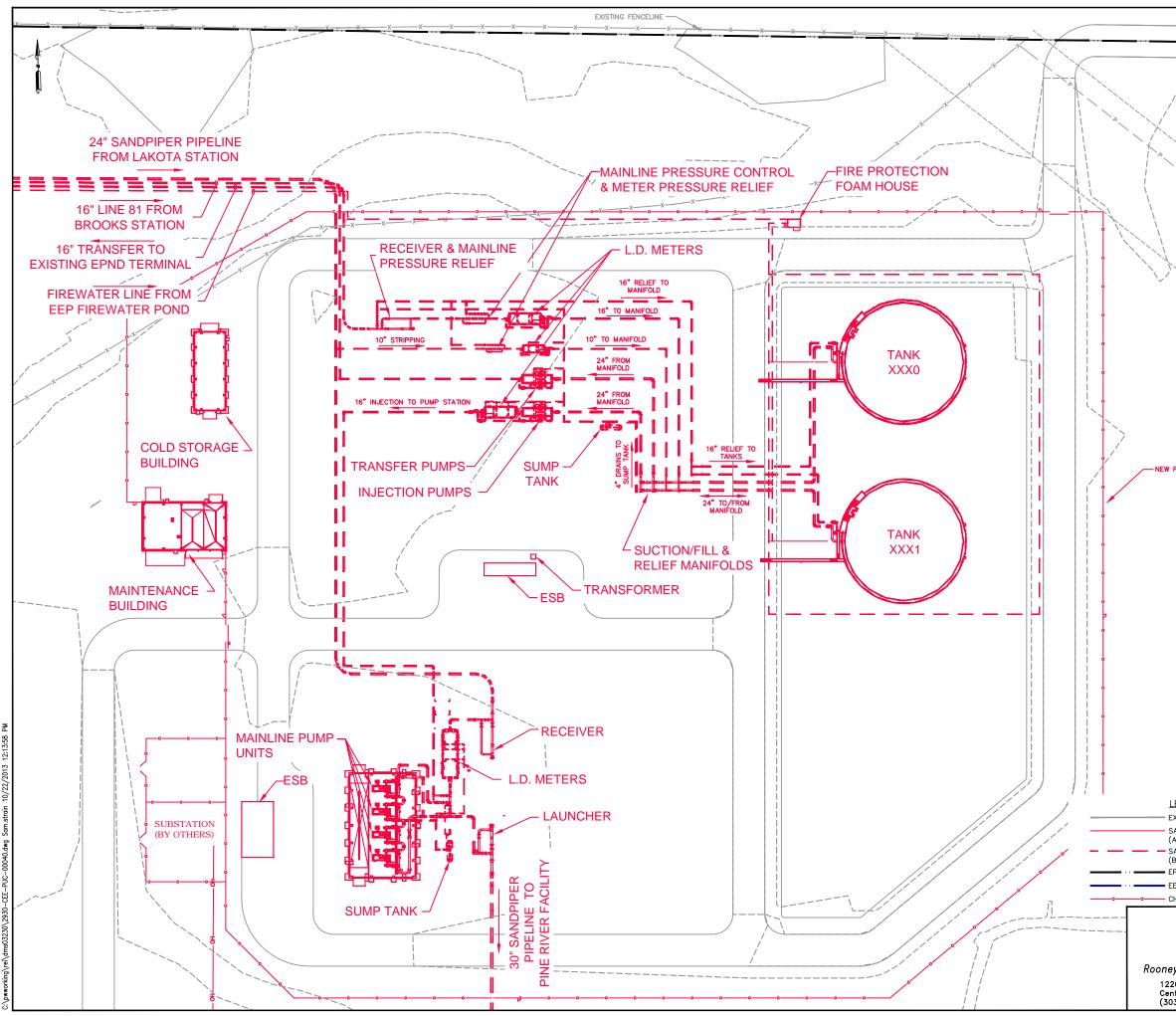
Appendix G.3

Preliminary Clearbrook, Minnesota Facility Drawings Preliminary Pine River, Minnesota Facility Drawing

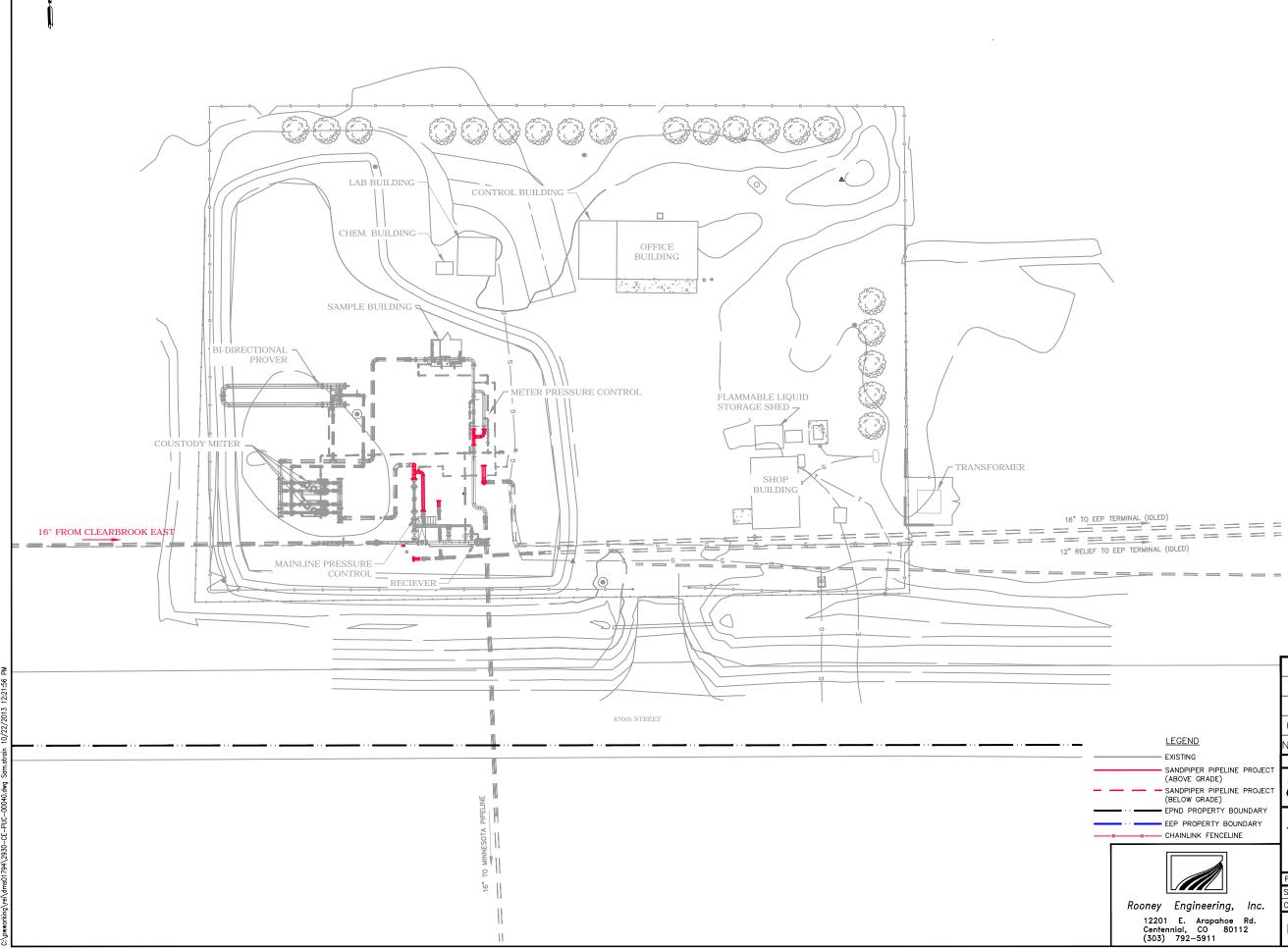
(These drawings indicate both the preliminary facility locations and designs pending additional engineering design and geotechnical site studies)



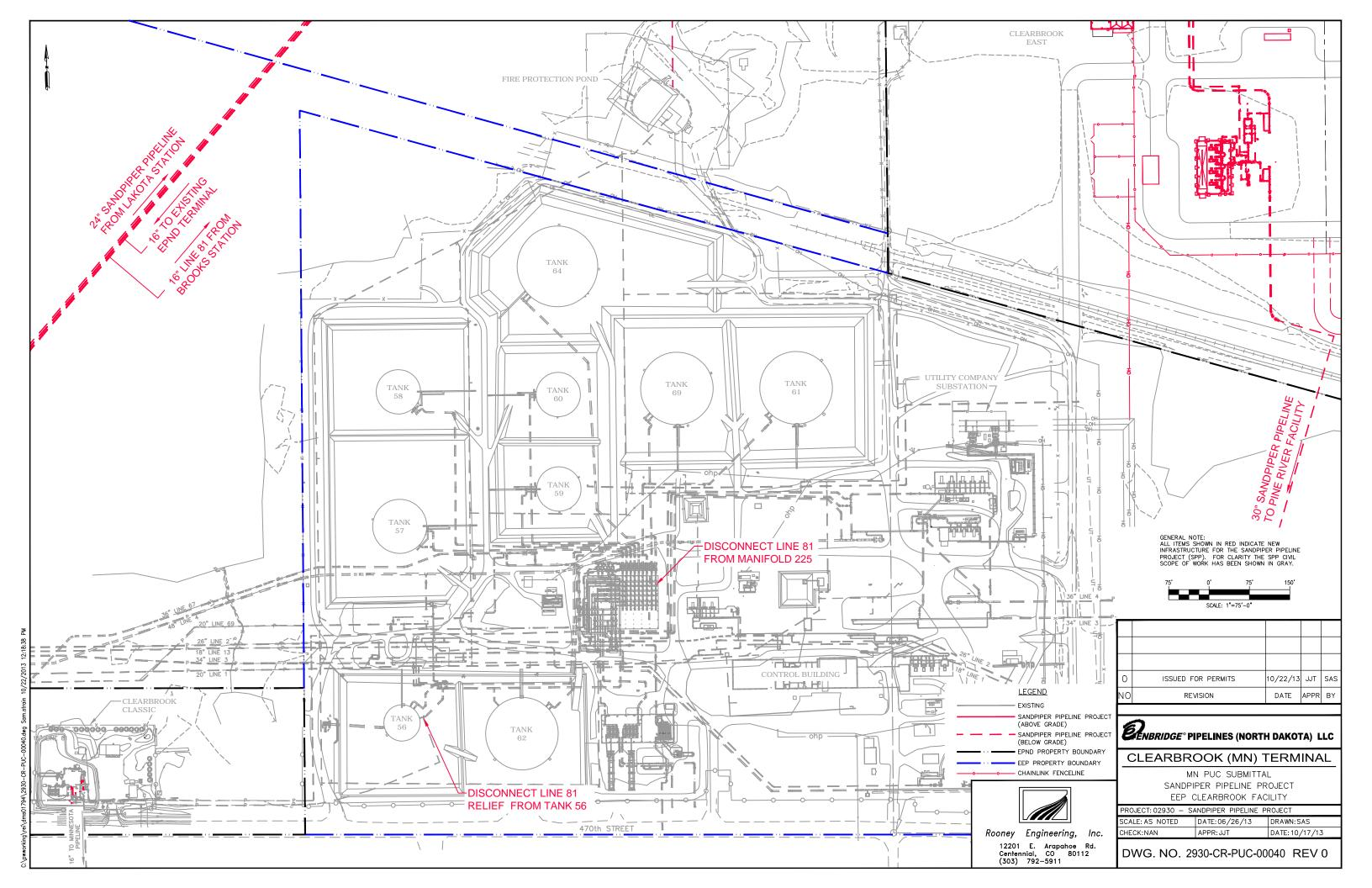
2201 E. Arapahoe Rd. entennial, CO 80112 DWG. NO. 2930-CEE-PUC-00030 REV (NS SI ON	
ALL ITEMS SHOWN IN RED INDICATE NEW INFRASTRUCTURE FOR THE SANDPIPER PIPELINE PROJECT (SPP). FOR CLARITY THE SPP OVIL SCOPE OF WORK HAS BEEN SHOWN IN GRAY. 240' 480' 5CALE: 1"=240'-0" SCALE: 1"=240'-0" SCALE: 1"=240'-0" CLEARENCE EXISTING SANDPIPER PIPELINE PROJECT (ABOVE GRADE) END PROPERTY BOUNDARY EEP ROPERTY BOUNDARY EEP PROPERTY BOUNDARY EEP PROPERTY BOUNDARY EEP ROPERTY BOUNDARY				
ALL TEMS SHOWN IN RED INDICATE NEW INFRASTRUCTURE FOR THE SANDPIPER PIPELINE PROJECT (SPP). FOR CLARITY THE SPP OIVIL SCOPE OF WORK HAS BEEN SHOWN IN GRAY. 240' 0' 240' 480' 5CALE: 1"=240'-0" SCALE: 1"=240'-0" SCALE				
ALL TEMS SHOWN IN RED INDICATE NEW INFRASTRUCTURE FOR THE SANDPIPER PIPELINE PROJECT (SPP). FOR CLARITY THE SPP CIVIL SCOPE OF WORK HAS BEEN SHOWN IN GRAY. 240' 0' 240' 480' 5CALE: 1"=240'-0" SCALE: 1"=240'-0" SCALE: 1"=240'-0" CLEARD SANDPIPER PIPELINE PROJECT (BELOW GRADE) SANDPIPER PIPELINE PROJECT CLEARBROOK (MN) TERMINA MN PUC SUBMITTAL SANDPIPER PIPELINE PROJECT OVERALL CLEARBROOK FACILITIES PROJECT: 02930 - SANDPIPER PIPELINE PROJECT SCALE: AS NOTED DATE: 06/26/13 DRAWN:SAS CHECK:NAN APPR: JJT DATE: 10/17/13 DWG. NO. 2930-CEE-PUC-00030 REV				
ALL TEMS SHOWN IN RED INDICATE NEW INFRASTRUCTURE FOR THE SANDPIPER PIPELINE PROJECT (SPP). FOR CLARITY THE SPP CIVIL SCOPE OF WORK HAS BEEN SHOWN IN GRAY. 240' 0' 240' 480' 5CALE: 1"=240'-0" SCALE: 1"=240'-0" SCALE: 1"=240'-0" CLEARD SANDPIPER PIPELINE PROJECT (BELOW GRADE) SANDPIPER PIPELINE PROJECT CLEARBROOK (MN) TERMINA MN PUC SUBMITTAL SANDPIPER PIPELINE PROJECT OVERALL CLEARBROOK FACILITIES PROJECT: 02930 - SANDPIPER PIPELINE PROJECT SCALE: AS NOTED DATE: 06/26/13 DRAWN:SAS CHECK:NAN APPR: JJT DATE: 10/17/13 DWG. NO. 2930-CEE-PUC-00030 REV				
ALL TEMS SHOWN IN RED INDICATE NEW INFRASTRUCTURE FOR THE SANDPIPER PIPELINE PROJECT (SPP). FOR CLARITY THE SPP CIVIL SCOPE OF WORK HAS BEEN SHOWN IN GRAY. 240' 0' 240' 480' 5CALE: 1"=240'-0" SCALE: 1"=240'-0" SCALE: 1"=240'-0" CLEARD SANDPIPER PIPELINE PROJECT (BELOW GRADE) SANDPIPER PIPELINE PROJECT CLEARBROOK (MN) TERMINA MN PUC SUBMITTAL SANDPIPER PIPELINE PROJECT OVERALL CLEARBROOK FACILITIES PROJECT: 02930 - SANDPIPER PIPELINE PROJECT SCALE: AS NOTED DATE: 06/26/13 DRAWN:SAS CHECK:NAN APPR: JJT DATE: 10/17/13 DWG. NO. 2930-CEE-PUC-00030 REV				
ALL TEMS SHOWN IN RED INDICATE NEW INFRASTRUCTURE FOR THE SANDPIPER PIPELINE PROJECT (SPP). FOR CLARITY THE SPP CIVIL SCOPE OF WORK HAS BEEN SHOWN IN GRAY. 240' 0' 240' 480' 5CALE: 1"=240'-0" SCALE: 1"=240'-0" SCALE: 1"=240'-0" CLEARD SANDPIPER PIPELINE PROJECT (BELOW GRADE) SANDPIPER PIPELINE PROJECT CLEARBROOK (MN) TERMINA MN PUC SUBMITTAL SANDPIPER PIPELINE PROJECT OVERALL CLEARBROOK FACILITIES PROJECT: 02930 - SANDPIPER PIPELINE PROJECT SCALE: AS NOTED DATE: 06/26/13 DRAWN:SAS CHECK:NAN APPR: JJT DATE: 10/17/13 DWG. NO. 2930-CEE-PUC-00030 REV				
ALL TEMS SHOWN IN RED INDICATE NEW INFRASTRUCTURE FOR THE SANDPIPER PIPELINE PROJECT (SPP). FOR CLARITY THE SPP CIVIL SCOPE OF WORK HAS BEEN SHOWN IN GRAY. 240' 0' 240' 480' 5CALE: 1"=240'-0" SCALE: 1"=240'-0" SCALE: 1"=240'-0" CLEARD SANDPIPER PIPELINE PROJECT (BELOW GRADE) SANDPIPER PIPELINE PROJECT CLEARBROOK (MN) TERMINA MN PUC SUBMITTAL SANDPIPER PIPELINE PROJECT OVERALL CLEARBROOK FACILITIES PROJECT: 02930 - SANDPIPER PIPELINE PROJECT SCALE: AS NOTED DATE: 06/26/13 DRAWN:SAS CHECK:NAN APPR: JJT DATE: 10/17/13 DWG. NO. 2930-CEE-PUC-00030 REV				
ALL TEMS SHOWN IN RED INDICATE NEW INFRASTRUCTURE FOR THE SANDPIPER PIPELINE PROJECT (SPP). FOR CLARITY THE SPP OIVIL SCOPE OF WORK HAS BEEN SHOWN IN GRAY. 240' 0' 240' 480' 5CALE: 1"=240'-0" SCALE: 1"=240'-0" SCALE				
ALL TEMS SHOWN IN RED INDICATE NEW INFRASTRUCTURE FOR THE SANDPIPER PIPELINE PROJECT (SPP). FOR CLARITY THE SPP OIVIL SCOPE OF WORK HAS BEEN SHOWN IN GRAY. 240' 0' 240' 480' 5CALE: 1"=240'-0" SCALE: 1"=240'-0" SCALE				
ALL ITEMS SHOWN IN RED INDICATE NEW INFRASTRUCTURE FOR THE SANDPIPER PIPELINE PROJECT (SPP). FOR CLARITY THE SPP OIVIL SCOPE OF WORK HAS BEEN SHOWN IN GRAY. 240' 0' 240' 480' 240' 0' 240' 480' SCALE: 1"=240'-0" SCALE: 1"=240'-0"			<u> </u>	
SCOPE OF WORK HAS BEEN SHOWN IN GRAY. 240' 0' 240' 480' SCALE: 1"=240'-0"	SHOWN IN RED INDICATE NEW TURE FOR THE SANDPIPER PIPELINE	ALL INFR	36° - 1.11	
LEGEND EXISTING SANDPIPER PIPELINE PROJECT ANDPIPER PIPELINE PROJECT BEND PROPERTY BOUNDARY EP PROPERTY BOUNDARY CHAINLINK FENCELINE MN PUC SUBMITTAL SANDPIPER PIPELINE PROJECT (ABOVE GRADE) EP PROPERTY BOUNDARY CHAINLINK FENCELINE MN PUC SUBMITTAL SANDPIPER PIPELINE CHAINLINK FENCELINE MN PUC SUBMITTAL SANDPIPER PIPELINE PROJECT: 02930 - SANDPIPER PIPELINE PROJECT OVERALL CLEARBROOK FACILITIES PROJECT: 02930 - SANDPIPER PIPELINE PROJECT SCALE: AS NOTED DATE: 10/17/13 DWG. NO. 2930-CEE-PUC-00030 REV	PP). FOR CLARITY THE SPP CIVIL NORK HAS BEEN SHOWN IN GRAY.	SCO	LINE	
LEGEND EXISTING SANDPIPER PIPELINE PROJECT (ABOVE GRADE) SANDPIPER PIPELINE PROJECT BEIND PROPERTY BOUNDARY EEP PROPERTY BOUNDARY CHAINLINK FENCELINE MIN PUC SUBMITTAL SANDPIPER PIPELINE SANDPIPER PROJECT BEIND PROPERTY BOUNDARY CHAINLINK FENCELINE MIN PUC SUBMITTAL SANDPIPER PIPELINE SANDPIPER PIPELINE PROJECT: 02930 - SANDPIPER PIPELINE PROJECT OVERALL CLEARBROOK FACILITIES PROJECT: 02930 - SANDPIPER PIPELINE PROJECT SCALE: AS NOTED DATE: 10/17/13 DATE: 10/17/13 DWG. NO. 2930-CEE-PUC-00030 REV	0' 240' 480'	240		
LEGEND EXISTING SANDPIPER PIPELINE PROJECT (ABOVE GRADE) SANDPIPER PIPELINE PROJECT (BELOW GRADE) EPND PROPERTY BOUNDARY EEP PROPERTY BOUNDARY CHAINLINK FENCELINE	SCALE: 1"=240'-0"	Ē		
LEGEND EXISTING SANDPIPER PIPELINE PROJECT (ABOVE GRADE) SANDPIPER PIPELINE PROJECT (BELOW GRADE) EPND PROPERTY BOUNDARY EEP PROPERTY BOUNDARY CHAINLINK FENCELINE				
LEGEND EXISTING SANDPIPER PIPELINE PROJECT (ABOVE GRADE) SANDPIPER PIPELINE PROJECT (BELOW GRADE) EPND PROPERTY BOUNDARY EEP PROPERTY BOUNDARY CHAINLINK FENCELINE				
LEGEND EXISTING SANDPIPER PIPELINE PROJECT (ABOVE GRADE) SANDPIPER PIPELINE PROJECT (BELOW GRADE) EPND PROPERTY BOUNDARY EEP PROPERTY BOUNDARY CHAINLINK FENCELINE	OR PERMITS 10/22/13 JJT SAS	0	-	
SANDPIPER PIPELINE PROJECT (ABOVE GRADE) SANDPIPER PIPELINE PROJECT (BELOW GRADE) EPND PROPERTY BOUNDARY EEP PROPERTY BOUNDARY CHAINLINK FENCELINE		-	ŀ	
SANDPIPER PIPELINE PROJECT (BELOW GRADE) EPND PROPERTY BOUNDARY EEP PROPERTY BOUNDARY CHAINLINK FENCELINE				SANDPIPER PIPELIN
EPPND PROPERTY BOUNDARY EEP PROPERTY BOUNDARY CHAINLINK FENCELINE Image: ChainLink fenceLine Chai	IPELINES (NORTH DAKOTA) LLC	E ENBRIDO	PIPELINE PROJECT	SANDPIPER PIPELIN
CHAINLINK FENCELINE MN PUC SUBMITTAL SANDPIPER PIPELINE PROJECT OVERALL CLEARBROOK FACILITIES PROJECT: 02930 - SANDPIPER PIPELINE PROJECT SCALE: AS NOTED Active Engineering, Inc. DATE: 06/26/13 DRAWN: SAS CHECK:NAN APPR: JJT DATE: 10/17/13 DWG. NO. 2930-CEE-PUC-00030 REV DWG. NO. 2930-CEE-PUC-00030 REV			ERTY BOUNDARY	EPND PROPERTY B
OVERALL CLEARBROOK FACILITIES PROJECT: 02930 - SANDPIPER PIPELINE PROJECT Scale: AS NOTED DATE:06/26/13 DRAWN:SAS CHECK:NAN APPR:JJT DWG. NO. 2930-CEE-PUC-00030 REV	N PUC SUBMITTAL			
Scale: AS NOTED DATE: 06/26/13 DRAWN: SAS Dey Engineering, Inc. CHECK:NAN APPR: JJT DATE: 10/17/13 2201 E. Arapahoe Rd. B0112 DWG. NO. 2930-CEE-PUC-00030 REV				
2201 E. Arapahoe Rd. entennial, CO 80112 DWG. NO. 2930-CEE-PUC-00030 REV (
entennial, CO 80112 DWG.NO.2930-CEE-PUC-00030 REV (APPR: JJT DATE: 10/17/13	CHECK:NAN		
	30-CEE-PUC-00030 REV 0	DWG. NO	CO 80112	

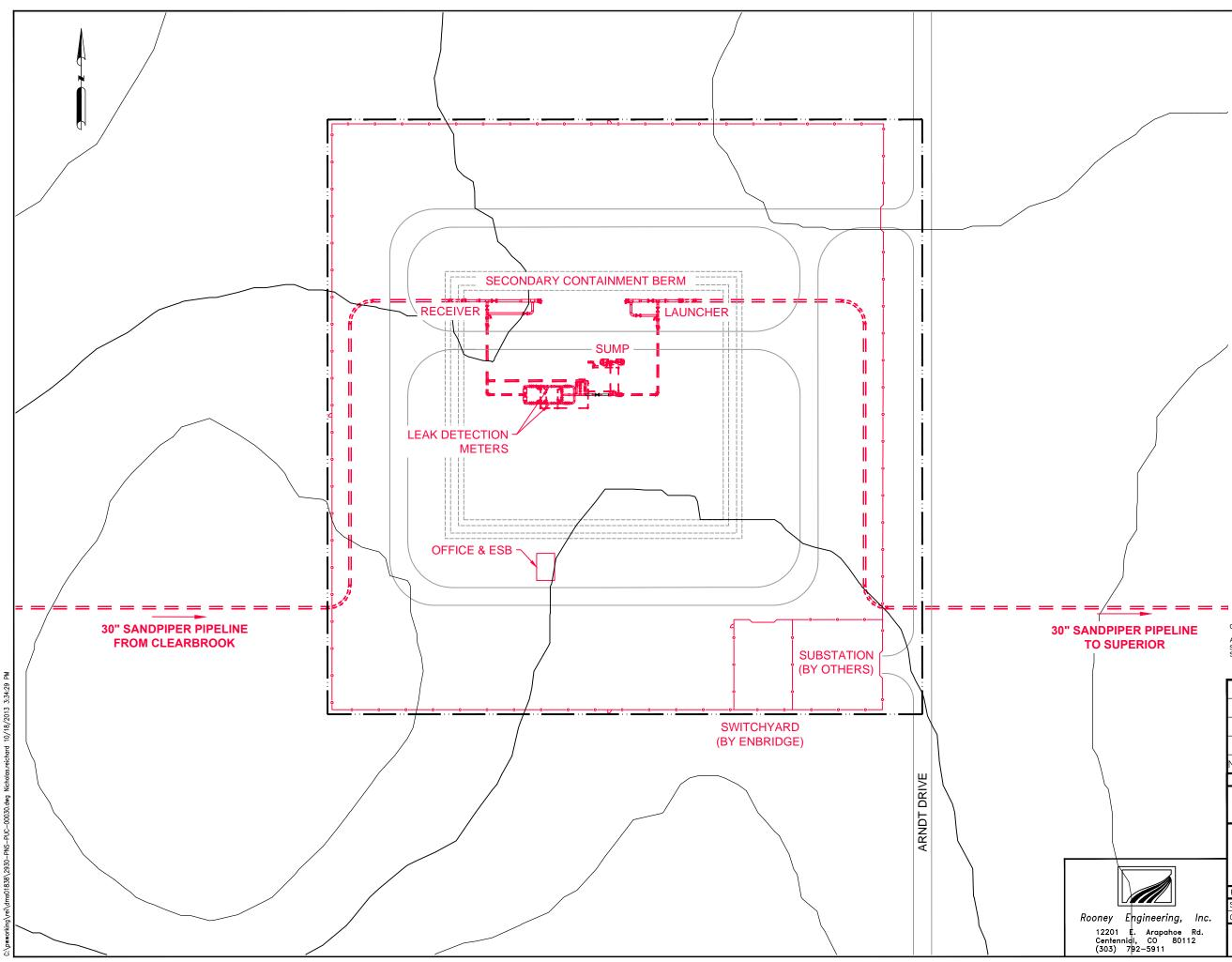


1			· · ·		
/		(
°					
		/			
	í				
	- /				
	į				1
360					/
GREAN	7				/
1 Aver	d			_/	
×	PAS .			/	
1	RA	Va			
		S S S S S S S S S S S S S S S S S S S	1		
See CREAT LANES					
		REAT P			
		CREAT LAKES EASTAGE PANOMISSION			
		EASEAS	. ``		
		"EN'T ANSNE	$\langle \rangle$	1	
		NOIS NON			<u> </u>
				`^	
EW FENCELINE					\sim
		·			
				1	
					\sim
		GENERAL NOTE:			
		ALL ITEMS SHOWN IN RED INDICATE INFRASTRUCTURE FOR THE SANDPIP	ER PIPELINE		
		PROJECT (SPP). FOR CLARITY THE SCOPE OF WORK HAS BEEN SHOWN	SPP CIVIL		
		60' 0' 60'	120'		
		SCALE: 1"=60'-0"			
		SCALE. 1 -00 -0			
					\vdash
			10 /00 /:-		
	0	ISSUED FOR PERMITS	10/22/13	JJT	SAS
LEGEND	NO	REVISION	DATE	APPR	ΒY
- EXISTING	H				
 SANDPIPER PIPELINE PROJECT (ABOVE GRADE) 		~			
SANDPIPER PIPELINE PROJECT		<i>ENBRIDGE</i> ° PIPELINES (NORTI			
(BELOW GRADE)		ENDRIDGE FIFELINES (NURI		A) L	
EPND PROPERTY BOUNDARY	$\left[\right]$	LEARBROOK (MN)	FRM	INA	
EEP PROPERTY BOUNDARY	1-	. ,		11 47	<u>`</u>
- CHAINLINK FENCELINE	1	MN PUC SUBMITTA			
	1	SANDPIPER PIPELINE PR			
		CLEARBROOK EAST FA			
		JECT: 02930 - SANDPIPER PIPELINE F	1		
	-	LE: AS NOTED DATE: 06/26/13	DRAWN:S		
oney Engineering, Inc.	CHE	CK:NAN APPR: JJT	DATE: 10,	/17/13	5
12201 E. Arapahoe Rd. Centennial, CO 80112	ח	NG. NO. 2930-CEE-PUC-0		ΕV	م I
(303) 792-5911	10	V.G. NO. 2330-CEE-FUC-U	0040 1	L V	~
(000) /02 0011					



		INFRASTRUC PROJECT (SI	DTE: CHOWN IN RED IN TURE FOR THE S PP). FOR CLARI PORK HAS BEEN	ANDPIPE	ER PIPELINE SPP CIVIL		
		20'	0' SCALE: 1"=20'-	20' -0"	40'		
	O ISSUED FOR PERMITS				10/22/13	JJT	SAS
<u>LEGEND</u> — EXISTING	NO	REVISION			DATE	APPR	ΒY
SANDPIPER PIPELINE PROJECT (ABOVE GRADE) SANDPIPER PIPELINE PROJECT (BELOW GRADE) EPND PROPERTY BOUNDARY EEP PROPERTY BOUNDARY		CLEARBR	-				
CHAINLINK FENCELINE		SANDPI	N PUC SUBN PER PIPELIN ROOK CLASS	IE PR	OJECT		
	PROJECT: 02930 - SANDPIPER PIPELINE PROJECT						
	SCA	LE: AS NOTED	DATE:06/26/	13	DRAWN:S	AS	
ey Engineering, Inc.	CHECK:NAN APPR: JJT DATE: 10/1					′17/13	
201 E. Arapahoe Rd. Intennial, CO 80112 03) 792–5911	DWG. NO. 2930-CE-PUC-00040 REV 0						





	0	ISSUED FO	DR PERMITS	10/18/13	JRW	JRH
\	NO	REV	ISION	DATE	APPR	ΒY
	0					
	BENBRI	<i>DGE</i> ° PI	PELINES (NORT	H DAKO	FA) L	LC
	PIN	E RI\	/ER (MN) F	ACILI	TΥ	
			N PUC SUBMITTA			
	SANDPIPER PIPELINE PROJECT PLOT PLAN					
	PROJECT: 02930 - SANDPIPER PIPELINE PROJECT					
	SCALE: AS NO	DTED	DATE:06/26/13	DRAWN: J	RH	
ney Engineering, Inc.	CHECK: TCC		APPR: JRW	DATE: 10,	/18/13	5
2201 E. Arapahoe Rd. entennidi, CO 80112 303) 792–5911	DWG. N	NO. 29	30-PNS-PUC-0	0030 R	EV	0

30" SANDPIPER PIPELINE TO SUPERIOR

GENERAL NOTE: ALL ITEMS SHOWN IN RED INDICATE NEW INFRASTRUCTURE FOR THE SANDPIPER PIPELINE PROJECT (SPP). FOR CLARITY THE SPP CIVIL SCOPE OF WORK HAS BEEN SHOWN IN GRAY.

