

PERMIT COMPLIANCE FILING

| Permittee: | Big Blue Wind Farm, LLC |
|---------------------------|---------------------------------------|
| Permit Type: | LWECS Site Permit |
| Project Location: | Faribault County, Jo Daviess Township |
| Commission Docket Number: | IP-6851/ WS-10-1238 |
| Submission: | Site Plan |
| Permit Condition: | Site Plans, Section 5.1 |
| Date of Submission: | 10/20/2011 |
| | |

In accordance with section 5.1 of the site permit for the Big Blue Wind Farm, the civil engineering drawings for site preparation and construction have been submitted. It should be noted that maps in other filings or previous permit documentation may not be accurate as to the final layout. Big Blue Wind Farm was in the process of finalizing the layout when some of the work was performed. Sheet 2 of 40 in the submitted set is representative of the final layout.

Attached to this supplemental filing to the Site Plan set are the following

人 <u>Crane Path</u>

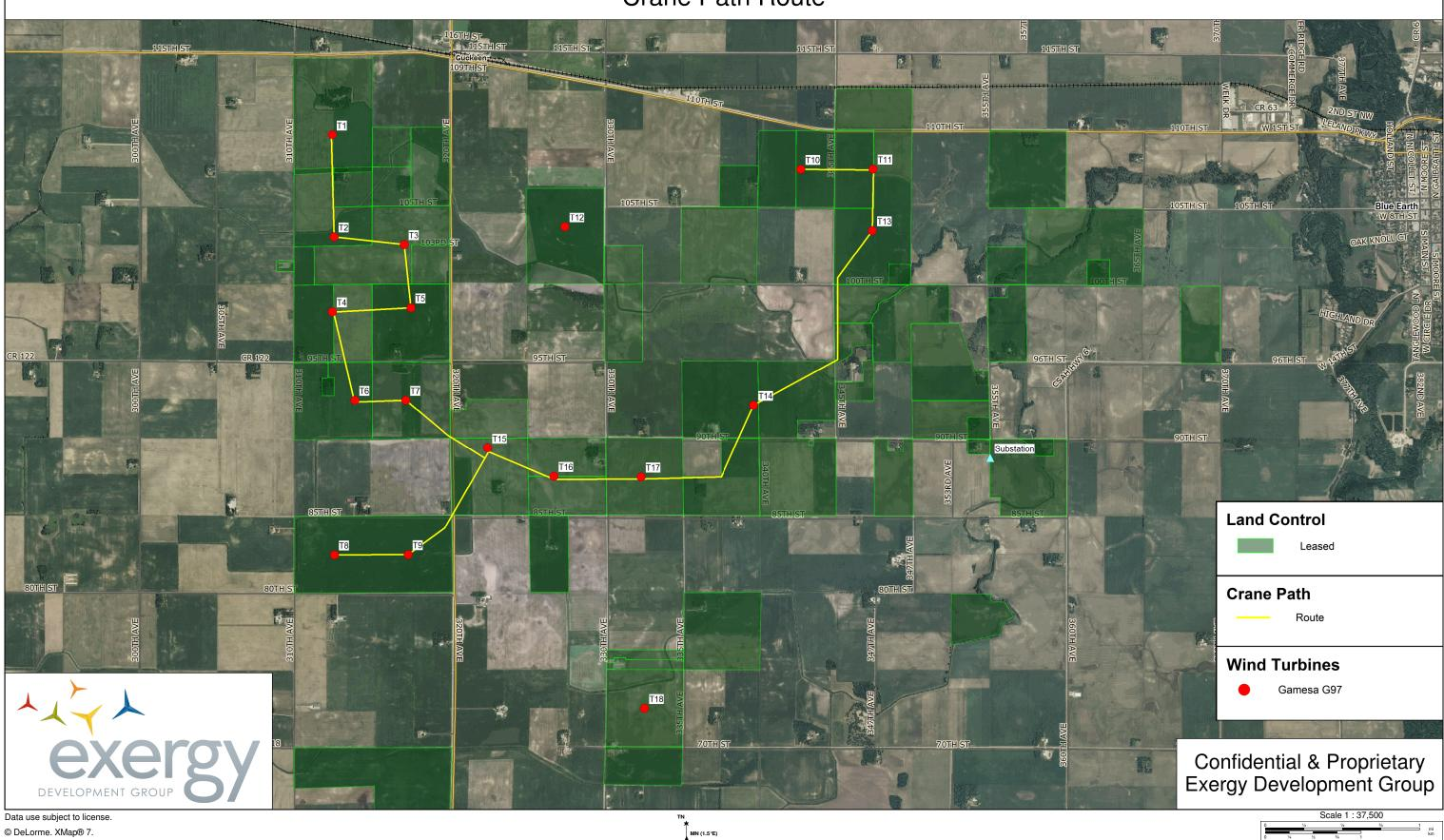
The anticipated crane path is based off of current information and planning. The final route will be based off of on-site topographic and terrain information available at that time. Individual crane erection will need to take place for turbines T12 and T18.

▲ Collector Lines

There are two circuits that feed the substation from the turbines. The lines are all underground and utilize only private land and county or township road rights-of-way.

The Big Blue Wind Farm substation connects to the Faribault ITC switchyard, being built adjacent to the 161 kV line that crosses that area.

BIG BLUE WIND FARM Crane Path Route

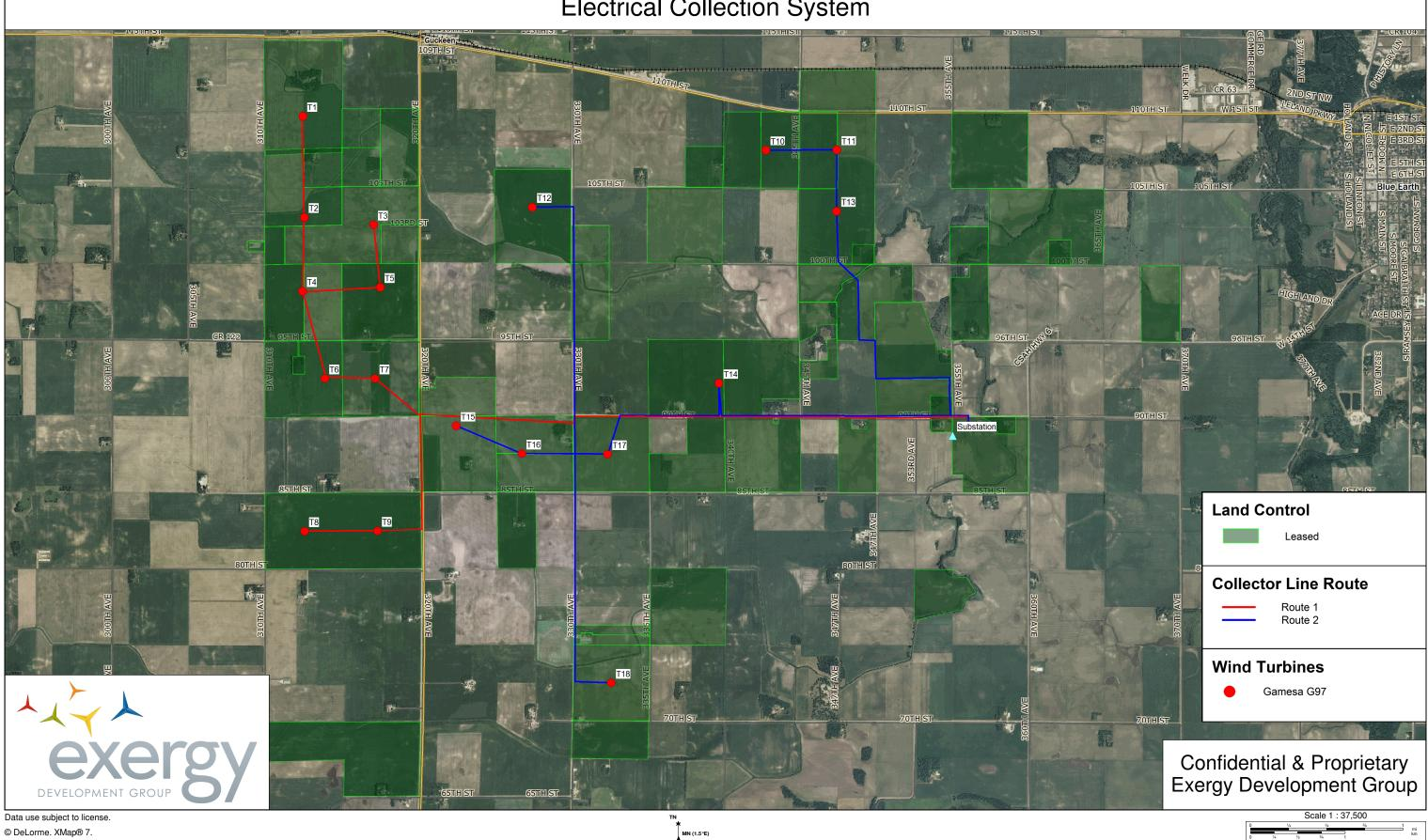


www.delorme.com

1 cm = 375.0 m

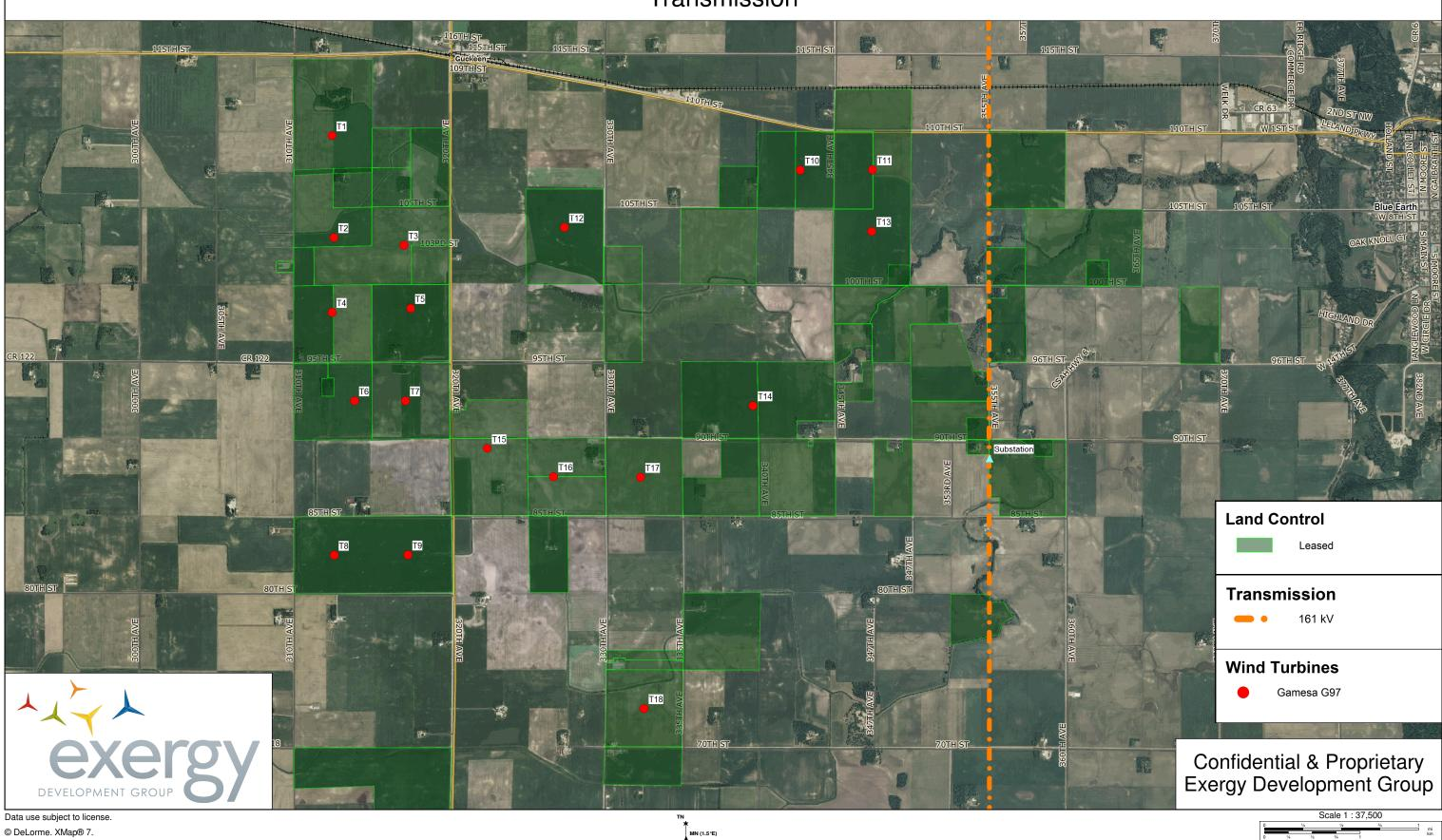
Data Zoom 12-4

BIG BLUE WIND FARM Electrical Collection System



www.delorme.com

BIG BLUE WIND FARM Transmission



www.delorme.com

Data Zoom 12-4

1 cm = 375.0 m

