#### BEFORE THE MINNESOTA PUBLIC UTILITIES COMMISSION

Nancy LangeChairDan LipschultzCommissionerMatthew SchuergerCommissionerKatie J. SiebenCommissionerJohn A. TumaCommissioner

In the Matter of the Application of Blazing Star Wind Farm 2, LLC for a Site Permit for the 200 MW Blazing Star 2 Wind Project in Lincoln County, Minnesota ISSUE DATE: November 6, 2018

DOCKET NO. IP-6985/WS-17-700

ORDER ISSUING SITE PERMIT WITH MODIFICATIONS

### PROCEDURAL HISTORY

On November 16, 2017, Blazing Star Wind Farm 2, LLC (Blazing Star 2) filed a site permit application for construction of a Large Wind Energy Conversion System of up to 200 megawatts (MW) in Lincoln County.

On May 11, 2018, the Commission issued a draft site permit for the proposed project and referred the case to the Office of Administrative Hearings to develop the record using summary proceedings under Minn. R. 7850.3800.

On August 6, 2018, the Administrative Law Judge Eric L. Lipman filed his Summary of Public Testimony, Findings of Fact, Conclusions of Law, and Recommendation (the ALJ's Report).

On August 21, 2018, the Department of Commerce, Energy Environmental Review and Analysis staff (EERA) and Blazing Star 2 filed exceptions to the ALJ's Report.

On October 11, 2018, the matter came before the Commission.

### FINDINGS AND CONCLUSIONS

# I. Statutory and Rule Criteria

Minn. Stat. ch. 216F and Minn. R. 7854 govern site permits for Large Wind Energy Conversion Systems (LWECS). Minn. Stat. § 216F.02 requires that an applicant for an LWECS satisfy applicable permitting criteria, including the criteria set forth in Minn. Stat. § 216E.03, subd. 7, which states:

# Subd. 7. Considerations in designating sites and routes.

- (a) The commission's site and route permit determinations must be guided by the state's goals to conserve resources, minimize environmental impacts, minimize human settlement and other land use conflicts, and ensure the state's electric energy security through efficient, cost-effective power supply and electric transmission infrastructure.
- (b) To facilitate the study, research, evaluation, and designation of sites and routes, the commission shall be guided by, but not limited to, the following considerations:
  - (1) evaluation of research and investigations relating to the effects on land, water and air resources of large electric power generating plants and high-voltage transmission lines and the effects of water and air discharges and electric and magnetic fields resulting from such facilities on public health and welfare, vegetation, animals, materials and aesthetic values, including baseline studies, predictive modeling, and evaluation of new or improved methods for minimizing adverse impacts of water and air discharges and other matters pertaining to the effects of power plants on the water and air environment:
  - (2) environmental evaluation of sites and routes proposed for future development and expansion and their relationship to the land, water, air and human resources of the state;
  - (3) evaluation of the effects of new electric power generation and transmission technologies and systems related to power plants designed to minimize adverse environmental effects;
  - (4) evaluation of the potential for beneficial uses of waste energy from proposed large electric power generating plants;
  - (5) analysis of the direct and indirect economic impact of proposed sites and routes including, but not limited to, productive agricultural land lost or impaired;
  - (6) evaluation of adverse direct and indirect environmental effects that cannot be avoided should the proposed site and route be accepted;
  - (7) evaluation of alternatives to the applicant's proposed site or route proposed pursuant to subdivisions 1 and 2;

- (8) evaluation of potential routes that would use or parallel existing railroad and highway rights-of-way;
- (9) evaluation of governmental survey lines and other natural division lines of agricultural land so as to minimize interference with agricultural operations;
- (10) evaluation of the future needs for additional highvoltage transmission lines in the same general area as any proposed route, and the advisability of ordering the construction of structures capable of expansion in transmission capacity through multiple circuiting or design modifications;
- (11) evaluation of irreversible and irretrievable commitments of resources should the proposed site or route be approved; and
- (12) when appropriate, consideration of problems raised by other state and federal agencies and local entities.
- (c) If the commission's rules are substantially similar to existing regulations of a federal agency to which the utility in the state is subject, the federal regulations must be applied by the commission.
- (d) No site or route shall be designated which violates state agency rules.
- (e) The commission must make specific findings that it has considered locating a route for a high-voltage transmission line on an existing high-voltage transmission route and the use of parallel existing highway right-of-way and, to the extent those are not used for the route, the commission must state the reasons.

Minn. R. 7854.0500, subp. 7, governs environmental review of proposed LWECS and reads as follows:

### Subp. 7. Environmental impacts.

An applicant for a site permit shall include with the application an analysis of the potential impacts of the project, proposed mitigative measures, and any adverse environmental effects that cannot be avoided, in the following areas:

- A. demographics, including people, homes, and businesses;
- B. noise;
- C. visual impacts;
- D. public services and infrastructure;
- E. cultural and archaeological impacts;

- F. recreational resources:
- G. public health and safety, including air traffic, electromagnetic fields, and security and traffic;
- H. hazardous materials;
- I. land-based economics, including agriculture, forestry, and mining;
- J. tourism and community benefits;
- K. topography;
- L. soils;
- M. geologic and groundwater resources;
- N. surface water and floodplain resources;
- O. wetlands:
- P. vegetation;
- Q. wildlife; and
- R. rare and unique natural resources.

The analysis of the environmental impacts required by this subpart satisfies the environmental review requirements of chapter 4410, parts 7849.1000 to 7849.2100, and Minnesota Statutes, chapter 116D. No environmental assessment worksheet or environmental impact statement shall be required on a proposed LWECS project.

# II. ALJ's Report

The ALJ held one public hearing on June 28, 2018 in Hendricks. One member of the public spoke at the hearing, and the Department of Natural Resources filed written comments during the comment period following the hearing.

The ALJ's Report applied the applicable statutory and rule criteria for evaluating the potential impacts of the proposed LWECS. Based on his analysis, the ALJ concluded that the proposed LWECS satisfies the applicable criteria, and that the draft site permit includes reasonable mitigation measures and conditions that address potential impacts. He recommended that the Commission issue the site permit.

The ALJ also recommended modifications to two proposed draft site permit conditions. First, he proposed a modification to section 3.1 to clarify that impacts from changes made to the wind turbine location or "wind turbine model" must be addressed. And he recommended a modification to Section 6.1 to conduct a feasibility study on the use of an aircraft detection lighting system (ADLS), which would ensure that a wind turbine has proper lighting installed to signal its location to low-flying aircraft in the area.

# III. Exceptions to the ALJ's Report

The EERA and Blazing Star 2 filed exceptions to primarily clarify certain Findings in the ALJ's Report that would not substantively alter the ALJ's Conclusions or Recommendation.

And although Blazing Star 2 initially opposed the EERA's recommendation to require use of ADLS, the parties ultimately agreed to modify Section 6.1 of the site permit, as follows:

6.1 Obstruction Marking and Lighting

Lighting installed pursuant to Section 5.2.27 of this permit shall comply with Aircraft Detection Lighting System standards specified in FAA Circular AC 70/7460-IL CHG 1 Chapter 14. Permittee may install an FAA approved lighting system without ADLS if the Permittee demonstrates, in a request for a site permit amendment, that despite its reasonable efforts to secure FAA approval for an ADLS, one of the following conditions exists:

- 1) The FAA denies the Permittee's application for an ADLS system;
  2) Permittee is unable to secure FAA approval in a timely manner;
  or
- 3) ADLS installation costs exceed \$2 million.

If any one of the above conditions occurs, the permittee may request a site permit amendment approval of a non-ADLS based system. The permit amendment request will be processed on an expedited basis following receipt of comments from the Department of Commerce, Energy Environmental Review and Analysis.

#### IV. Commission Action

The ALJ's Report is well-reasoned, comprehensive, and thorough, and the Commission concurs with the ALJ's Recommendation to issue a site permit to Blazing Star 2 for the LWECS of up to 200 MW.

The Commission also concurs with the parties that it is reasonable to modify Section 6.1 of the site permit, as shown above, and to make other recommended clarifications to the ALJ's Report, as identified by the parties, and as set forth in the ordering paragraphs below. The Commission will therefore adopt the ALJ's Report with these modifications and issue the site permit to Blazing Star 2, as attached.

#### **ORDER**

- 1. The Commission hereby adopts the ALJ's Summary of Public Testimony, Findings of Fact, Conclusions of Law and Recommendation for the up to 200 MW Blazing Star 2 Large Wind Energy Conversion System in Lincoln County, as modified:
  - a. to include EERA edits to the Findings of Fact relating to Permit Condition 3.1 by modifying Findings 6 and 7 and adding Finding 7B, as set forth in the EERA's exceptions to the ALJ's Report.
  - b. to correct language on Project ownership by modifying Finding 114, as shown in Blazing Star 2's exceptions to the ALJ's Report.
- 2. The Commission modifies Findings 107 and 212 and replaces Findings 213-216 with new language in Finding 213, all of which are shown in the EERA's exceptions to the ALJ's Report.

- 3. The Commission hereby modifies Condition 6.1 of the site permit to read as follows:
  - 6.1 Obstruction Marking and Lighting
    Lighting installed pursuant to Section 5.2.27 of this permit shall
    comply with Aircraft Detection Lighting System standards specified
    in FAA Circular AC 70/7460-IL CHG 1 Chapter 14. Permittee may
    install an FAA approved lighting system without ADLS if the
    Permittee demonstrates, in a request for a site permit amendment,
    that despite its reasonable efforts to secure FAA approval for an
    ADLS, one of the following conditions exists:
  - 1) The FAA denies the Permittee's application for an ADLS system; 2) Permittee is unable to secure FAA approval in a timely manner; or
  - 3) ADLS installation costs exceed \$2 million.

If any of the above three conditions occur, the permittee may request a site permit amendment approval of a non-ADLS based system. The permit amendment request will be processed on an expedited basis following receipt of comments from the Department of Commerce, Energy Environmental Review and Analysis.

- 4. The Commission hereby issues the site permit, as attached, and in the form authorized by the Commission in its May 11, 2018 order and incorporates the permit amendments recommended by the Administrative Law Judge, consistent with the Findings modified by the Commission herein.
- 5. This order shall become effective immediately.

BY ORDER OF THE COMMISSION

Daniel P. Wolf
Executive Secretary



This document can be made available in alternative formats (e.g., large print or audio) by calling 651.296.0406 (voice). Persons with hearing loss or speech disabilities may call us through their preferred Telecommunications Relay Service or email <a href="mailto:consumer.puc@state.mn.us">consumer.puc@state.mn.us</a> for assistance.

#### STATE OF MINNESOTA PUBLIC UTILITIES COMMISSION

# SITE PERMIT FOR A LARGE WIND ENERGY CONVERSION SYSTEM

# IN LINCOLN COUNTY

# ISSUED TO BLAZING STAR WIND FARM 2

# **PUC DOCKET NO. 17-700**

In accordance with the requirements of Minnesota Statutes Chapter 216F and Minnesota Rules Chapter 7854, this site permit is hereby issued to:

# **Blazing Star Wind Farm 2, LLC**

The Permittee is authorized by this site permit to construct and operate to build the up to 200 megawatt (MW) Blazing Star Wind Farm 2 Project (Project) in Lincoln County, MN. The Large Wind Energy Conversion System and associated facilities shall be built within the site identified in this permit and as portrayed on the official site maps, and in compliance with the conditions specified in this permit.

This site permit shall expire thirty (30) years from the date of this approval.

Approved and adopted this 6th day of November, 2018

BY ORDER OF THE COMMISSION

Daniel P. Wolf, Executive Secretary

To request this document in alternative formats, such as large print or audio, call 651-296-0406 (voice). Persons with a hearing or speech impairment may call us through their preferred Telecommunications Relay Service or email consumer.puc@state.mn.us for assistance.

# **CONTENTS**

1.0	SITE	E PERMIT	1
1.1 1.2		eemptionplication Compliance	
2.0	•	JECT DESCRIPTION	
2.1	As	sociated Facilities	2
2.2	Pro	eject Location	2
3.0	DES	IGNATED SITE	2
3.1	Tu	rbine Layout	2
4.0	SET	BACKS AND SITE LAYOUT RESTRICTIONS	3
4.1	Wi	nd Access Buffer	3
4.2	Re	sidences	3
4.3		ise	
4.4		ads	
4.5		blic Lands	
4.6		etlands	
4.7		tive Prairie	
4.8		nd and Gravel Operations	
4.9		nd Turbine Towers	
4.1		rbine Spacing	
4.1		eteorological Towers	
4.1		iation	
4.1	3 Fo	otprint Minimization	6
5.0	GEN	ERAL CONDITIONS	6
5.1	No	tification	6
5.2	Co	nstruction and Operation Practices	6
4	5.2.1	Field Representative	
4	5.2.2	Site Manager	
4	5.2.3	Employee Training and Education of Permit Terms and Conditions	
	5.2.4	Topsoil Protection	
	5.2.5	Soil Compaction	
	5.2.6	Soil Erosion and Sediment Control.	
	5.2.7	Wetlands	
	5.2.8	Vegetation Management	
	5.2.9	Application of Pesticides	
	5.2.10	Invasive Species	
4	5.2.11	Noxious Weeds	9

5.2.1	2 Public Roads	10
5.2.1	3 Turbine Access Roads	10
5.2.1	4 Private Roads	10
5.2.1	5 Archaeological and Historic Resources	11
5.2.1	6 Interference	11
5.2.1	7 Livestock Protection	11
5.2.1	8 Fences	11
5.2.1	9 Drainage Tiles	12
5.2.2	0 Equipment Storage	12
5.2.2	1 Restoration	12
5.2.2	1	
5.2.2	3 Pollution and Hazardous Waste	
5.2.2	$\varepsilon$	
	5 Public Safety	
	6 Tower Identification	
	7 Federal Aviation Administration Lighting	
	Communication Cables	
	Electrical Collector and Feeder Lines	
	Other Requirements	
5.5.1		
5.5.2	Other Permits and Regulations	14
6.0 SP	PECIAL CONDITIONS	14
6.1 A	Aircraft Detection Lighting System	15
	Scenic Byways	
7.0 SU	JRVEYS AND REPORTING	15
7.1 I	Biological and Natural Resource Inventories	15
	Shadow Flicker	
7.3 V	Wake Loss Studies	16
7.4	Noise Studies	16
7.5 A	Avian and Bat Protection	16
7.5.1	Operational Phase Fatality Monitoring	16
7.5.2	Avian and Bat Protection Plan	16
7.5.3	Quarterly Incident Reports	17
7.5.4	Immediate Incident Reports	17
7.5.1	Turbine Operational Curtailment	18
8.0 AU	UTHORITY TO CONSTRUCT LWECS	18
8.1 V	Wind Rights	18
8.2 I	Power Purchase Agreement	

8.3	Failure to Commence Construction	19
9.0	COMPLAINT PROCEDURES	19
10.0	COMPLIANCE REQUIREMENTS	19
10.1	$\epsilon$	
10.2	Pre-Operation Meeting	19
10.3	Site Plan	20
10.4	Status Reports	21
10.5	Notification to the Commission	21
10.6	As-Builts	21
10.7	GPS Data	21
10.8	Project Energy Production	21
10.9	Wind Resource Use	22
10.1	0 Emergency Response	22
10.1	1 Extraordinary Events	22
11.0	DECOMMISSIONING, RESTORATION, AND ABANDONMENT	22
11.1	Decommissioning Plan	22
11.2	Site Restoration	23
11.3	Abandoned Turbines	23
12.0	COMMISSION AUTHORITY AFTER PERMIT ISSUANCE	23
12.1	Final Boundaries	23
12.2	Expansion of Site Boundaries	24
12.3	Periodic Review	24
12.4	Modification of Conditions	24
12.5	More Stringent Rules	24
12.6	Right of Entry	24
12.7	Proprietary Information	25
13.0	PERMIT AMENDMENT	
14.0	TRANSFER OF PERMIT	25
15.0	REVOCATION OR SUSPENSION OF PERMIT	26
16.0	EXPIRATION DATE	26

# **ATTACHMENTS**

Official Site Permit Maps

Attachment A - Complaint Procedures for Permitted Energy Facilities

Attachment B - Compliance Filing Procedures for Permitted Energy Facilities

### 1.0 SITE PERMIT

The Minnesota Public Utilities Commission (Commission) hereby issues this site permit to Blazing Star Wind Farm (Permittee) pursuant to Minnesota Statutes Chapter 216F and Minnesota Rules Chapter 7854. This permit authorizes the Permittee to construct and operate the Blazing Star Wind Farm 2 (Project), an up to 200 megawatt (MW) nameplate capacity Large Wind Energy Conversion System (LWECS) and associated facilities in Lincoln County, MN. The LWECS and associated facilities shall be built within the site identified in this permit and as identified in the attached official site permit map(s), hereby incorporated into this document.

# 1.1 Preemption

Pursuant to Minn. Stat. § 216F.07, this permit shall be the sole site approval required for the location, construction, and operation of this project and this permit shall supersede and preempt all zoning, building, and land use rules, regulations, and ordinances adopted by regional, county, local, and special purpose governments.

# 1.2 Application Compliance

The Permittee shall comply with those practices set forth in its Site Permit Application, dated September 2, 2016, more recent revisions, and the record of this proceeding unless this permit established a different requirement in which case this permit shall prevail.

Attachment 3 contains a summary of compliance filings, which is provided solely for the convenience of the Permittee. If this permit conflicts or is not consistent with Attachment 3, the conditions in this permit will control.

### 2.0 PROJECT DESCRIPTION

The Blazing Star Wind Farm 2 will be up to 200 MW LWECS, consisting of 67 to 100 wind turbines ranging in size from 2 to 3 MW. The LWECS will consist solely of one turbine model, or a combination of turbine models, selected from the following: Gamesa G126 (2.625 MW), GE 2.5-116 (2.5 MW), Vestas 110 (2.0 MW), and Acciona 3.0-132 (3.0 MW) as identified in the Permittee's Site Permit Application.

The initial project area included approximately 57,800 acres of land, of which the Project currently holds leases on 38,313 acres.

### 2.1 Associated Facilities

Associated facilities for the Project will include permanent meteorological towers and other weather data collection systems, and electrical collection and communications system, access roads, temporary laydown and staging areas, the Project substation and associated equipment and an operation and maintenance facility.

# 2.2 Project Location

The project is located in the following:

County	Township Name	Township	Range	Section
Lincoln	Diamond Lake	110	45	3-6, 9-10, 16
Lincoln	Drammen	110	46	1-2
Lincoln	Ash Lake	111	45	4-9, 16-22, 27-34
Lincoln	Shaokatan	111	46	1-17, 20-21, 24, 34-36
Lincoln	Royal	112	45	3-10, 16-22, 28-33
Lincoln	Hendricks	112	47	1, 12-14, 23-27, 29-36
Lincoln	Marble	113	45	16, 21-22, 27-28, 31-35

#### 3.0 DESIGNATED SITE

The site designated by the Commission for the Blazing Star Wind Farm 2 is the site depicted on the official site permit maps attached to this permit. Within the site permit boundary, the project and associated facilities shall be located on lands for which the permittee has obtained wind rights. Wind rights or easements have been obtained by the permittee and include approximately 38,313 acres of land under easement and with participation agreements.

# 3.1 Turbine Model and Layout

The preliminary wind turbine and associated facility layouts are shown on the official site maps attached to this permit. The preliminary layout represents the approximate location of wind turbines and associated facilities within the project boundary and identifies a layout that seeks to minimize the overall potential human and environmental impacts of the project, which were evaluated in the permitting process.

The final layout depicting the location of each wind turbine and associated facility shall be located within the project boundary. The project boundary serves to provide the Permittee with the flexibility to make minor adjustments to the preliminary layout to accommodate requests by landowners, local government units, federal and state agency requirements, and unforeseen

conditions encountered during the detailed engineering and design process. Any modification to the <u>wind turbine model or the</u> location of a wind turbine and associated facility depicted in the preliminary layout shall be done in such a manner to have comparable overall human and environmental impacts and shall be specifically identified in the site plan pursuant to Section 10.3.

### 4.0 SETBACKS AND SITE LAYOUT RESTRICTIONS

#### 4.1 Wind Access Buffer

Wind turbine towers shall not be placed less than five rotor diameters on the prevailing wind directions and three rotor diameters on the non-prevailing wind directions from the perimeter of the property where the Permittee does not hold the wind rights, without the approval of the Commission. This section does not apply to public roads and trails.

#### 4.2 Residences

Wind turbine towers shall not be located closer than 1,000 feet from all residences or the distance required to comply with the noise standards pursuant to Minn. R. 7030.0040, established by the Minnesota Pollution Control Agency, whichever is greater.

### 4.3 Noise

The wind turbine towers shall be placed such that the Permittee shall, at all times, comply with noise standards established by the Minnesota Pollution Control Agency as of the date of this permit and at all appropriate locations. The noise standards are found in Minnesota Rules Chapter 7030. Turbine operation shall be modified or turbines shall be removed from service if necessary to comply with these noise standards. The Permittee or its contractor may install and operate turbines as close as the minimum setback required in this permit, but in all cases shall comply with Minnesota Pollution Control Agency noise standards. The Permittee shall be required to comply with this condition with respect to all homes or other receptors in place as of the time of construction, but not with respect to such receptors built after construction of the towers.

#### 4.4 Roads

Wind turbines and meteorological towers shall not be located closer than 250 feet from the edge of the nearest public road right-of-way.

### 4.5 Public Lands

Wind turbines and associated facilities including foundations, access roads, underground cable, and transformers, shall not be located in publicly-owned lands that have been designated for recreational or conservation purposes, including, but not limited to, Waterfowl Production Areas, State Wildlife Management Areas, Scientific and Natural Areas or county parks, except in the event that the public entity owning those lands enters into a land lease and easement with the Permittee. Wind turbines towers shall also comply with the setbacks of Section 4.1.

#### 4.6 Wetlands

Wind turbines and associated facilities including foundations, access roads, underground cable and transformers, shall not be placed in public waters wetlands, as shown on the public water inventory maps prescribed by Minnesota Statutes Chapter 103G, except that electric collector or feeder lines may cross or be placed in public waters or public waters wetlands subject to permits and approvals by the Minnesota Department of Natural Resources and the United States Army Corps of Engineers, and local units of government as implementers of the Minnesota Wetlands Conservation Act.

### 4.7 Native Prairie

Wind turbines and associated facilities including foundations, access roads, collector and feeder lines, underground cable, and transformers shall not be placed in native prairie, as defined in Minn. Stat. § 84.02, subd. 5, unless addressed in a prairie protection and management plan and shall not be located in areas enrolled in the Native Prairie Bank Program. Construction activities, as defined in Minn. Stat. § 216E.01, shall not impact native prairie unless addressed in a prairie protection and management plan.

The Permittee shall prepare a prairie protection and management plan in consultation with the Minnesota Department of Natural Resources if native prairie, as defined in Minn. Stat. § 84.02, subd. 5, is identified within the site boundaries. The Permittee shall file the plan 30 days prior to submitting the site plan required by Section 10.3 of this permit. The plan shall address steps that will be taken to avoid impacts to native prairie and mitigation to unavoidable impacts to native prairie by restoration or management of other native prairie areas that are in degraded condition, by conveyance of conservation easements, or by other means agreed to by the Permittee, the Minnesota Department of Natural Resources, and the Commission.

# 4.8 Sand and Gravel Operations

Wind turbines and all associated facilities, including foundations, access roads, underground cable, and transformers shall not be located within active sand and gravel operations, unless otherwise negotiated with the landowner.

#### 4.9 Wind Turbine Towers

Structures for wind turbines shall be self-supporting tubular towers. The towers may be up to 150 meters (492 feet) above grade measured at hub height.

# 4.10 Turbine Spacing

The turbine towers shall be constructed within the site boundary as shown in the official site maps. The turbine towers shall be spaced no closer than three rotor diameters in the non-prevailing wind directions and five rotor diameters on the prevailing wind directions. If required during final micro-siting of the turbine towers to account for topographic conditions, up to 20 percent of the towers may be sited closer than the above spacing but the Permittee shall minimize the need to site the turbine towers closer.

### 4.11 Meteorological Towers

Permanent towers for meteorological equipment shall be free standing. Permanent meteorological towers shall not be placed less than 250 feet from the edge of the nearest public road right-of-way and from the boundary of the Permittee's site control, or in compliance with the county ordinance regulating meteorological towers in the county the tower is built, whichever is more restrictive. Meteorological towers shall be placed on property the Permittee holds the wind or other development rights.

Meteorological towers shall be marked as required by the Federal Aviation Administration. There shall be no lights on the meteorological towers other than what is required by the Federal Aviation Administration. This restriction shall not apply to infrared heating devices used to protect the wind monitoring equipment.

#### 4.12 Aviation

The Permittee shall not place wind turbines or associated facilities in a location that could create an obstruction to navigable airspace of public and private airports (as defined in Minn. R. 8800.0100, subp. 24(a) and 24(b)) in Minnesota, adjacent states, or provinces. The Permittee shall apply the minimum obstruction clearance for private airports pursuant to Minn. R.

8800.1900, subp. 5. Setbacks or other limitations shall be followed in accordance with the Minnesota Department of Transportation, Department of Aviation, and the Federal Aviation Administration. The Permittee shall notify owners of all known airports within six miles of the project prior to construction.

### **4.13** Footprint Minimization

The Permittee shall design and construct the LWECS so as to minimize the amount of land that is impacted by the LWECS. Associated facilities in the vicinity of turbines such as electrical/electronic boxes, transformers, and monitoring systems shall, to the greatest extent feasible, be mounted on the foundations used for turbine towers or inside the towers unless otherwise negotiated with the affected landowner.

#### 5.0 GENERAL CONDITIONS

The Permittee shall comply with the following conditions during construction and operation of the LWECS and associated facilities over the life of this permit.

#### 5.1 Notification

Within 30 days of permit issuance, the Permittee shall send a copy of the permit and the complaint procedures to any regional development commission, county auditor and environmental office, and city and township clerk in which any part of the site is located. Within 30 days of permit issuance, the Permittee shall provide all affected landowners with a copy of this permit and the complaint procedures. In no case shall the landowner receive this site permit and complaint procedures less than five days prior to the start of construction on their property. The Permittee shall contact landowners prior to entering the property or conducting maintenance within the site, unless otherwise negotiated with the affected landowner.

# 5.2 Construction and Operation Practices

The Permittee shall comply with the construction practices, operation and maintenance practices, and material specifications described in the Public Utilities Commission Site Permit Application for a Large Wind Energy Conversion System Blazing Star Wind Farm 2 Lincoln County, Minnesota, and the record of the proceedings unless this permit establishes a different requirement in which case this permit shall prevail.

# 5.2.1 Field Representative

The Permittee shall designate a field representative responsible for overseeing compliance with the conditions of this permit during construction of the project. This person shall be accessible by telephone or other means during normal business hours throughout site preparation, construction, cleanup, and restoration.

The Permittee shall file with the Commission the name, address, email, phone number, and emergency phone number of the field representative 14 days prior to commencing construction. The Permittee shall provide the field representative's contact information to affected landowners, residents, local government units and other interested persons 14 days prior to commencing construction. The Permittee may change the field representative at any time upon notice to the Commission, affected landowners, residents, local government units and other interested persons.

### 5.2.2 Site Manager

The Permittee shall designate a site manager responsible for overseeing compliance with the conditions of this permit during the commercial operation and decommissioning phases of the project. This person shall be accessible by telephone or other means during normal business hours for the life of this permit.

The Permittee shall file with the Commission the name, address, email, phone number, and emergency phone number of the site manager 14 days prior to commercial operation of the facility. The Permittee shall provide the site manager's contact information to affected landowners, residents, local government units and other interested persons 14 days prior to commercial operation of the facility. The Permittee may change the site manager at any time upon notice to the Commission, affected landowners, residents, local government units and other interested persons.

# 5.2.3 Employee Training and Education of Permit Terms and Conditions

The Permittee shall inform all employees, contractors, and other persons involved in the construction and ongoing operation of the LWECS of the terms and conditions of this permit.

### 5.2.4 Topsoil Protection

The Permittee shall implement measures to protect and segregate topsoil from subsoil on all lands unless otherwise negotiated with the affected landowner.

# 5.2.5 Soil Compaction

The Permittee shall implement measures to minimize soil compaction of all lands during all phases of the project's life and shall confine compaction to as small an area as practicable.

#### 5.2.6 Soil Erosion and Sediment Control

The Permittee shall implement those erosion prevention and sediment control practices recommended by the Minnesota Pollution Control Agency Construction Stormwater Program.

If construction of the facility disturbs more than one acre of land, or is sited in an area designated by the Minnesota Pollution Control Agency as having potential for impacts to water resources, the Permittee shall obtain a National Pollutant Discharge Elimination System (NPDES)/State Disposal System (SDS) Construction Stormwater Permit from the Minnesota Pollution Control Agency that provides for the development of a Stormwater Pollution Prevention Plan (SWPPP) that describes methods to control erosion and runoff.

The Permittee shall implement reasonable measures to minimize erosion and sedimentation during construction and shall employ perimeter sediment controls, protect exposed soil by promptly planting, seeding, using erosion control blankets and turf reinforcement mats, stabilizing slopes, protecting storm drain inlets, protecting soil stockpiles, and controlling vehicle tracking. Contours shall be graded as required so that all surfaces provide for proper drainage, blend with the natural terrain, and are left in a condition that will facilitate re-vegetation and prevent erosion. All areas disturbed during construction of the facilities shall be returned to preconstruction conditions.

#### 5.2.7 Wetlands

Construction in wetland areas shall occur during frozen ground conditions to minimize impacts, to the extent feasible. When construction during winter is not possible, wooden or composite mats shall be used to protect wetland vegetation. Soil excavated from the wetlands and riparian areas shall be contained and managed in accordance with all applicable wetland permits. Wetlands and riparian areas shall be accessed using the shortest route possible in order to minimize travel through wetland areas and prevent unnecessary impacts.

Wetland and water resource areas disturbed by construction activities shall be restored to preconstruction conditions, in accordance with all applicable wetland permits. Restoration of the wetlands will be performed by the Permittee in accordance with the requirements of applicable state and federal permits or laws and landowner agreements.

# 5.2.8 Vegetation Management

The Permittee shall disturb or clear the project site only to the extent necessary to assure suitable access for construction, safe operation and maintenance of the project. The Permittee shall minimize the number of trees to be removed in selecting the site layout specifically preserving to the maximum extent practicable windbreaks, shelterbelts, living snow fences, and vegetation, to the extent that such actions do not violate sound engineering principles.

# 5.2.9 Application of Pesticides

The Permittee shall restrict pesticide use to those pesticides and methods of application approved by the Minnesota Department of Agriculture, Minnesota Department of Natural Resources, and the U.S. Environmental Protection Agency. Selective foliage or basal application shall be used when practicable. All pesticides shall be applied in a safe and cautious manner so as not to damage adjacent properties including crops, orchards, tree farms, apiaries, or gardens. The Permittee shall contact the landowner or designee to obtain approval for the use of pesticide at least 14 days prior to any application on their property. The landowner may request that there be no application of pesticides on any part of the site within the landowner's property. The Permittee shall provide notice of pesticide application to affected landowners, and known beekeepers operating apiaries within three miles of the project site at least 14 days prior to such application.

# 5.2.10 Invasive Species

The Permittee shall employ best management practices to avoid the potential spread of invasive species on lands disturbed by project construction activities. The Permittee shall develop an Invasive Species Prevention Plan to prevent the introduction and spread of invasive species on lands disturbed by project construction activities and file with the Commission 14 days prior to the pre-construction meeting.

### 5.2.11 Noxious Weeds

The Permittee shall take all reasonable precautions against the spread of noxious weeds during all phases of construction. When utilizing seed to establish temporary and permanent vegetative cover on exposed soil, the Permittee shall select site appropriate seed certified to be free of noxious weeds. The Permittee shall consult with landowners on the selection and use of seed for replanting. To the extent possible, the Permittee shall use native seed mixes.

#### 5.2.12 Public Roads

At least 14 days prior to the pre-construction meeting, the Permittee shall identify all state, county, or township roads that will be used for the project and shall notify the Commission and the state, county, or township governing body having jurisdiction over the roads to determine if the governmental body needs to inspect the roads prior to use of these roads. Where practical, existing roadways shall be used for all activities associated with the project. Where practical, all-weather roads shall be used to deliver cement, turbines, towers, assembled nacelles, and all other heavy components to and from the turbine sites.

The Permittee shall prior to the use of such roads, make satisfactory arrangements with the appropriate state, county, or township governmental body having jurisdiction over roads to be used for construction of the project, for maintenance and repair of roads that may be subject to increased impacts due to transportation of equipment and project components. The Permittee shall notify the Commission of such arrangements upon request.

#### 5.2.13 Turbine Access Roads

The Permittee shall construct the least number of turbine access roads necessary to safely and efficiently operate the project and satisfy landowner requests. Access roads shall be low profile roads so that farming equipment can cross them and shall be covered with Class 5 gravel or similar material. Access roads shall not be constructed across streams and drainage ditches without required permits and approvals. When access roads are constructed across streams, drainage ways, or drainage ditches, the access roads shall be designed and constructed in a manner so runoff from the upper portions of the watershed can readily flow to the lower portion of the watershed. Any access roads that are constructed across streams or drainage ditches shall be designed and constructed in a manner that maintains existing fish passage. Access roads that are constructed across grassed waterways, which provide drainage for surface waters that are ephemeral in nature, are not required to maintain or provide fish passage. Access roads shall be constructed in accordance with all necessary township, county or state road requirements and permits.

### 5.2.14 Private Roads

The Permittee shall promptly repair private roads or lanes damaged when moving equipment or when obtaining access to the site, unless otherwise negotiated with the affected landowner.

# 5.2.15 Archaeological and Historic Resources

The Permittee shall make every effort to avoid impacts to identified archaeological and historic resources when constructing the LWECS. In the event that a resource is encountered, the Permittee shall contact and consult with the State Historic Preservation Office and the State Archaeologist. Where feasible, avoidance of the resource is required. Where not feasible, mitigation must include an effort to minimize project impacts on the resource consistent with State Historic Preservation Office and State Archaeologist requirements.

Prior to construction, workers shall be trained about the need to avoid cultural properties, how to identify cultural properties, and procedures to follow if undocumented cultural properties, including gravesites, are found during construction. If human remains are encountered during construction, the Permittee shall immediately halt construction at such location and promptly notify local law enforcement and the State Archaeologist. Construction at such location shall not proceed until authorized by local law enforcement and the State Archaeologist.

#### 5.2.16 Interference

At least 14 days prior to the pre-construction meeting, the Permittee shall submit to the Commission, an assessment of television and radio signal reception, microwave signal patterns, and telecommunications in the project area. The assessment shall be designed to provide data that can be used in the future to determine whether the turbines and associated facilities are the cause of disruption or interference of television or radio reception, microwave patterns, or telecommunications in the event residents should complain about such disruption or interference after the turbines are placed in operation. The Permittee shall be responsible for alleviating any disruption or interference of these services caused by the turbines or any associated facilities.

The Permittee shall not operate the project so as to cause microwave, television, radio, telecommunications, or navigation interference in violation of Federal Communications Commission regulations or other law. In the event the project or its operations cause such interference, the Permittee shall take timely measures necessary to correct the problem.

#### 5.2.17 Livestock Protection

The Permittee shall take precautions to protect livestock during all phases of the project's life.

#### **5.2.18** Fences

The Permittee shall promptly replace or repair all fences and gates removed or damaged during all phases of the project's life unless otherwise negotiated with the affected landowner. When the

Permittee installs a gate where electric fences are present, the Permittee shall provide for continuity in the electric fence circuit.

# 5.2.19 Drainage Tiles

The Permittee shall take into account, avoid, promptly repair or replace all drainage tiles broken or damaged during all phases of project's life unless otherwise negotiated with affected landowner.

# 5.2.20 Equipment Storage

The Permittee shall not locate temporary equipment staging areas on lands under its control unless negotiated with affected landowner. Temporary equipment staging areas shall not be located in wetlands or native prairie as defined in Sections 4.6 and 4.7.

#### 5 2 21 Restoration

The Permittee shall, as soon as practical following construction of each turbine, restore the areas affected by construction to the condition that existed immediately before construction began, to the extent possible. The time period to complete restoration may be no longer than 12 months after completion of the construction, unless otherwise negotiated with the affected landowner. Restoration shall be compatible with the safe operation, maintenance and inspection of the project. Within 60 days after completion of all restoration activities, the Permittee shall advise the Commission in writing of the completion of such activities.

### 5.2.22 Cleanup

All waste and scrap that is the product of construction shall be removed from the site and all premises on which construction activities were conducted and properly disposed of upon completion of each task. Personal litter, including bottles, cans, and paper from construction activities shall be removed on a daily basis.

#### 5.2.23 Pollution and Hazardous Waste

All appropriate precautions to protect against pollution of the environment shall be taken by the Permittee. The Permittee shall be responsible for compliance with all laws applicable to the generation, storage, transportation, clean up and disposal of all wastes generated during construction and restoration of the site.

# 5.2.24 Damages

The Permittee shall fairly restore or compensate landowners for damage to crops, fences, private roads and lanes, landscaping, drain tile, or other damages sustained during construction.

# 5.2.25 Public Safety

The Permittee shall provide educational materials to landowners adjacent to the site and, upon request, to interested persons about the project and any restrictions or dangers associated with the project. The Permittee shall also provide any necessary safety measures such as warning signs and gates for traffic control or to restrict public access. The Permittee shall submit the location of all underground facilities, as defined in Minn. Stat. § 216D.01, subd. 11, to Gopher State One Call following the completion of construction at the site.

#### 5.2.26 Tower Identification

All turbine towers shall be marked with a visible identification number.

# 5.2.27 Federal Aviation Administration Lighting

Towers shall be marked as required by the Federal Aviation Administration. There shall be no lights on the towers other than what is required by the Federal Aviation Administration. This restriction shall not apply to infrared heating devices used to protect the wind monitoring equipment.

#### 5.3 Communication Cables

The Permittee shall place all communication and supervisory control and data acquisition cables underground and within or adjacent to the land necessary for turbine access roads unless otherwise negotiated with the affected landowner.

#### 5.4 Electrical Collector and Feeder Lines

Collector lines that carry electrical power from each individual transformer associated with a wind turbine to an internal project interconnection point shall be buried underground. Collector lines shall be placed within or adjacent to the land necessary for turbine access roads unless otherwise negotiated with the affected landowner.

Feeder lines that carry power from an internal project interconnection point to the project substation or interconnection point on the electrical grid may be overhead or underground.

Feeder line locations shall be negotiated with the affected landowner. Any overhead or underground feeder lines that parallel public roads shall be placed within the public rights-of-way or on private land immediately adjacent to public roads. If overhead feeder lines are located within public rights-of-way, the Permittee shall obtain approval from the governmental unit responsible for the affected right-of-way.

Collector and feeder line locations shall be located in such a manner as to minimize interference with agricultural operations including, but not limited, to existing drainage patterns, drain tile, future tiling plans, and ditches. Safety shields shall be placed on all guy wires associated with overhead feeder lines. The Permittee shall submit the engineering drawings of all collector and feeder lines in the site plan pursuant to Section 10.3.

### 5.5 Other Requirements

# 5.5.1 Safety Codes and Design Requirements

The LWECS and associated facilities shall be designed to meet or exceed all relevant local and state codes, Institute of Electrical and Electronics Engineers, Inc. standards, the National Electric Safety Code, and North American Electric Reliability Corporation requirements. The Permittee shall report to the Commission on compliance with these standards upon request.

# 5.5.2 Other Permits and Regulations

The Permittee shall comply with all applicable state rules and statutes. The Permittee shall obtain all required permits for the project and comply with the conditions of those permits unless those permits conflict with or are preempted by federal or state permits and regulations. A list of the permits known to be required is included in the permit application. At least 14 days prior to the preconstruction meeting, the Permittee shall submit a filing demonstrating that it has obtained such permits. The Permittee shall provide a copy of any such permit upon Commission request.

The Permittee shall comply with all terms and conditions of permits or licenses issued by the counties, cities, and municipalities affected by the project that do not conflict with or are not preempted by federal or state permits and regulations.

### 6.0 SPECIAL CONDITIONS

Special conditions shall take precedence over other conditions of this permit should there be a conflict.

# 6.1 Aircraft Detection Lighting System

Lighting installed pursuant to Section 5.2.27 of this permit shall comply with Aircraft Detection Lighting System standards specified in FAA Circular AC 70/7460-IL CHG 1 Chapter 14. Permittee may install an FAA approved lighting system without ADLS if the Permittee demonstrates, in a request for a site permit amendment, that despite its reasonable efforts to secure FAA approval for an ADLS, one of the following conditions exists:

- 1) The FAA denies the Permittee's application for an ADLS system,
- 2) Permittee is unable to secure FAA approval in a timely manner,
- 3) ADLS installation costs exceed \$2 million.

If any of the above three conditions occur, the permittee may request a site permit amendment approval of a non-ADLS based system. The permit amendment request will be processed on an expedited basis following receipt of comments from the Department of Commerce, Energy Environmental Review and Analysis.

# 6.2 Scenic Byways

The Permittee shall coordinate with MnDOT and any other designated local stakeholders, to identify project related impacts to The King of Trails Scenic Byway (U.S. Highway 75). The Permittee will work to avoid impacts to the Scenic Byway, and mitigation for unavoidable impacts will be developed in coordination with MnDOT, the local stakeholder group, and Department of Commerce.

#### 7.0 SURVEYS AND REPORTING

# 7.1 Biological and Natural Resource Inventories

The Permittee, in consultation with the Commission and the Department of Natural Resources, shall design and conduct pre-construction desktop and field inventories of existing wildlife management areas, scientific and natural areas, recreation areas, native prairies and forests, wetlands, and any other biologically sensitive areas within the project site and assess the presence of state- or federally-listed or threatened species. The results of the inventories shall be filed with the Commission at least 30 days prior to the pre-construction meeting to confirm compliance of conditions in this permit. The Permittee shall file with the Commission, any biological surveys or studies conducted on this project, including those not required under this permit.

### 7.2 Shadow Flicker

At least 14 days prior to the pre-construction meeting, the Permittee shall provide data on shadow flicker for each residence of non-participating landowners and participating landowners

within and outside of the project boundary potentially subject to turbine shadow flicker exposure. Information shall include the results of modeling used, assumptions made, and the anticipated levels of exposure from turbine shadow flicker for each residence. The Permittee shall provide documentation on its efforts to avoid, minimize and mitigate shadow flicker exposure. The results of any modeling shall be filed with the Commission at least 14 days prior to the preconstruction meeting to confirm compliance with conditions of this permit.

#### 7.3 Wake Loss Studies

At least 14 days prior to the pre-construction meeting, the Permittee shall file with the Commission the pre-construction micro-siting analysis leading to the final tower locations and an estimate of total project wake losses. As part of the annual report on project energy production required under Section 10.8 of the permit the Permittee shall file with the Commission any operational wake loss studies conducted on this project during the calendar year preceding the report.

#### 7.4 Noise Studies

The Permittee shall file a proposed methodology for the conduct of a post-construction noise study at least 14 days prior to the pre-construction meeting. The Permittee shall develop the post-construction noise study methodology in consultation with the Department of Commerce. The study must incorporate the Department of Commerce Noise Study Protocol to determine the operating LWECS noise levels at different frequencies and at various distances from the turbines at various wind directions and speeds. The Permittee must conduct the post-construction noise study and file with the Commission the completed post-construction noise study within 18 months of commencing commercial operation.

### 7.5 Avian and Bat Protection

# 7.5.1 Operational Phase Fatality Monitoring

The Permittee shall utilize a qualified third party to conduct a minimum of two full years of avian and bat fatality monitoring following the commencement of the operational phase of the project. Monitoring activities and results will be coordinated directly with MN DNR, USFWS, and the Commission. Detailed monitoring protocols, agency coordination, and any avoidance and minimization measures will be detailed in the project's ABPP.

### 7.5.2 Avian and Bat Protection Plan

The Permittee shall comply with the provisions of the Avian and Bat Protection Plan (ABPP) submitted for this project on November 16, 2017, and revisions resulting from the annual audit of ABPP implementation. The first annual audit and revision will be filed with the Commission

14 days before the preconstruction meeting and revisions should include any updates associated with final construction plans. The ABPP must address steps to be taken to identify and mitigate impacts to avian and bat species during the construction phase and the operation phase of the project. The ABPP shall also include formal and incidental post-construction fatality monitoring, training, wildlife handling, documentation (e.g., photographs), and reporting protocols for each phase of the project.

The Permittee shall, by the 15th of March following each complete or partial calendar year of operation, file with the Commission an annual report detailing findings of its annual audit of ABPP practices. The annual report shall include summarized and raw data of bird and bat fatalities and injuries and shall include bird and bat fatality estimates for the project using agreed upon estimators from the prior calendar year. The annual report shall also identify any deficiencies or recommended changes in the operation of the project or in the ABPP to reduce avian and bat fatalities and shall provide a schedule for implementing the corrective or modified actions. The Permittee shall provide a copy of the report to the Minnesota Department of Natural Resources and to the U.S. Fish and Wildlife Service at the time of filing with the Commission.

# 7.5.3 Quarterly Incident Reports

The Permittee shall submit quarterly avian and bat reports to the Commission. Quarterly reports are due by the 15th of January, April, July, and October commencing the day following commercial operation and terminating upon the expiration of this permit. Each report shall identify any dead or injured avian and bat species, location of find by turbine number, and date of find for the reporting period in accordance with the reporting protocols. If a dead or injured avian or bat species is found, the report shall describe the potential cause of the occurrence (if known) and the steps taken to address future occurrences. The Permittee shall provide a copy of the report to the Minnesota Department of Natural Resources and to the U.S. Fish and Wildlife Service at the time of filing with the Commission.

### 7.5.4 Immediate Incident Reports

The Permittee shall notify the Commission, U.S. Fish and Wildlife Service, and the Minnesota Department of Natural Resources within 24 hours of the discovery of any of the following:

- (a) five or more dead or injured birds or bats within a five day reporting period;
- (b) one or more dead or injured state threatened, endangered, or species of special concern;
- (c) one or more dead or injured federally listed species, including species proposed for listing; or
- (d) one or more dead or injured bald or golden eagle(s).

In the event that one of the four discoveries listed above should be made, the Permittee must file with the Commission within seven days, a compliance report identifying the details of what was discovered, the turbine where the discovery was made, a detailed log of agencies and individuals contacted, and current plans being undertaken to address the issue.

### 7.5.1 Turbine Operational Curtailment

The Permittee shall operate all facility turbines so that all turbines are locked, or feathered, up to the manufacturer's standard cut-in speed, from ½ hour before sunset to ½ hour after sunrise, from April 1 to October 31, of each year of operation through the life of the project..

All operating turbines at the facility must be equipped with operational software that is capable of allowing for adjustment of turbine cut-in speeds.

#### 8.0 AUTHORITY TO CONSTRUCT LWECS

# 8.1 Wind Rights

At least 14 days prior to the pre-construction meeting, the Permittee shall demonstrate that it has obtained the wind rights and any other rights necessary to construct and operate the project within the boundaries authorized by this permit. Nothing in this permit shall be construed to preclude any other person from seeking a permit to construct a wind energy conversion system in any area within the boundaries of the project covered by this permit if the Permittee does not hold exclusive wind rights for such areas.

### 8.2 Power Purchase Agreement

In the event the Permittee does not have a power purchase agreement or some other enforceable mechanism for sale of the electricity to be generated by the project at the time this permit is issued, the Permittee shall provide notice to the Commission when it obtains a commitment for purchase of the power. This permit does not authorize construction of the project until the Permittee has obtained a power purchase agreement or some other enforceable mechanism for sale of the electricity to be generated by the project. In the event the Permittee does not obtain a power purchase agreement or some other enforceable mechanism for sale of the electricity to be generated by the project within two years of the issuance of this permit, the Permittee must advise the Commission of the reason for not having such commitment. In such event, the Commission may determine whether this permit should be amended or revoked. No amendment or revocation of this permit may be undertaken except in accordance with Minn. R. 7854.1300.

### **8.3** Failure to Commence Construction

If the Permittee has not completed the pre-construction surveys required under this permit and commenced construction of the project within two years of the issuance of this permit, the Permittee must advise the Commission of the reason construction has not commenced. In such event, the Commission shall make a determination as to whether this permit should be amended or revoked. No revocation of this permit may be undertaken except in accordance with applicable statutes and rules, including Minn. R. 7854.1300.

#### 9.0 COMPLAINT PROCEDURES

Prior to the start of construction, the Permittee shall submit to the Commission the procedures that will be used to receive and respond to complaints. The procedures shall be in accordance with the requirements of Minn. R. 7829.1500 or Minn. R. 7829.1700, and as set forth in the complaint procedures attached to this permit (Attachment A).

# 10.0 COMPLIANCE REQUIREMENTS

Failure to timely and properly make compliance filings required by this permit is a failure to comply with the conditions of this permit. Compliance filings must be electronically filed with the Commission. Attachment B to this permit contains a summary of compliance filings, which is provided solely for the convenience of the Permittee. If this permit conflicts, or is not consistent with Attachment B, the conditions in this permit will control.

### **10.1** Pre-Construction Meeting

Prior to the start of any construction, the Permittee shall participate in a pre-construction meeting with the Department of Commerce and Commission staff to review pre-construction filing requirements, scheduling, and to coordinate monitoring of construction and site restoration activities. Within 14 days following the pre-construction meeting, the Permittee shall file with the Commission, a summary of the topics reviewed and discussed and a list of attendees. The Permittee shall indicate in the filing the construction start date.

### **10.2** Pre-Operation Meeting

At least 14 days prior to commercial operation of the facility, the Permittee shall participate in a pre-operation meeting with the Department of Commerce and Commission staff to coordinate field monitoring of operation activities for the project. Within 14 days following the pre-operation meeting, the Permittee shall file with the Commission, a summary of the topics reviewed and discussed and a list of attendees.

### 10.3 Site Plan

At least 14 days prior to the pre-construction meeting, the Permittee shall provide the Commission, the Department and the Lincoln County Environmental Office with a site plan that includes specifications and drawings for site preparation and grading; specifications and locations of all turbines and other structures to be constructed including all electrical equipment, collector and feeder lines, pollution control equipment, fencing, roads, and other associated facilities; and procedures for cleanup and restoration. The documentation shall include maps depicting the site boundary and layout in relation to that approved by this permit. The Permittee shall document, through GIS mapping, compliance with the setbacks and site layout restrictions required by this permit, including compliance with the noise standards pursuant to Minnesota Rules Chapter 7030. At the same time, the Permittee shall notify affected landowners and city and town clerks that the site plan is on file with the Commission and the Lincoln County Environmental Office. The Permittee may submit a site plan and engineering drawings for only a portion of the project if the Permittee intends to commence construction on certain parts of the project before completing the site plan and engineering drawings for other parts of the project.

The Permittee may not commence construction until the 30 days has expired or until the Commission has advised the Permittee in writing that it has completed its review of the documents and determined that the planned construction is consistent with this permit. If the Permittee intends to make any significant changes to its site plan or the specifications and drawings after submission to the Commission, the Permittee shall notify the Commission, the Department, the Lincoln County Environmental Office, city and town clerks, and the affected landowners at least five days before implementing the changes. No changes shall be made that would be in violation of any of the terms of this permit.

In the event that previously unidentified human and environmental conditions are discovered during construction that by law or pursuant to conditions outlined in this permit would preclude the use of that site as a turbine site, the Permittee shall have the right to move or relocate turbine site. Under these circumstances, the Permittee shall notify the Commission, the Department, the Minnesota Pollution Control Agency, the Minnesota Department of Natural Resources, the Lincoln County Environmental Office, city and town clerks, and the affected landowners of any turbines that are to be relocated, and provide the previously unidentified environmental conditions and how the movement of the turbine mitigates the human and environmental impact at least five days before implementing the changes. No changes shall be made that would be in violation of any terms of this permit.

# 10.4 Status Reports

The Permittee shall file status reports with the Commission on progress regarding site construction. The Permittee need not report more frequently than monthly. Reports shall begin with the commencement of site construction and continue until completion of site restoration.

### 10.5 Notification to the Commission

At least three days before the project is to commence commercial operation, the Permittee shall file with the Commission the date on which the project will commence commercial operation and the date on which construction was completed.

#### 10.6 As-Builts

Within 90 days after completion of construction, the Permittee shall submit copies of all final asbuilt plans and specifications developed during the project.

#### 10.7 GPS Data

Within 90 days after completion of construction, the Permittee shall submit to the Commission, in the format requested by the Commission, geo-spatial information (e.g., ArcGIS compatible map files, GPS coordinates, associated database of characteristics) for all structures associated with the large wind energy conversion system.

### 10.8 Project Energy Production

The Permittee shall, by February 1st following each complete or partial year of project operation, file a report with the Commission on the monthly energy production of the project including:

- (a) the installed nameplate capacity of the permitted project;
- (b) the total monthly energy generated by the project in MW hours;
- (c) the monthly capacity factor of the project;
- (d) yearly energy production and capacity factor for the project;
- (e) the operational status of the project and any major outages, major repairs, or turbine performance improvements occurring in the previous year; and
- (f) any other information reasonably requested by the Commission.

This information shall be considered public and must be filed electronically.

#### 10.9 Wind Resource Use

The Permittee shall, by February 1st following each complete or partial calendar year of operation, file with the Commission the average monthly and average annual wind speed collected at one permanent meteorological tower during the preceding year or partial year of operation. This information shall be considered public and must be filed electronically.

# 10.10 Emergency Response

The Permittee shall prepare an Emergency Response Plan in consultation with the emergency responders having jurisdiction over the facility prior to project construction. The Permittee shall submit a copy of the plan, along with any comments from emergency responders, to the Commission at least 14 days prior to the pre-construction meeting and a revised plan, if any, at least 14 days prior to the pre-operation meeting. The Permittee shall provide as a compliance filing confirmation that the Emergency Response Plan was provided to the emergency responders and Public Safety Answering Points (PSAP) with jurisdiction over the facility prior to commencement of construction. The Permittee shall obtain and register the facility address or other location indicators acceptable to the emergency responders and PSAP having jurisdiction over the facility.

### 10.11 Extraordinary Events

Within 24 hours of discovery of an occurrence, the Permittee shall notify the Commission of any extraordinary event. Extraordinary events include but shall not be limited to: fires, tower collapse, thrown blade, acts of sabotage, collector or feeder line failure, and injured worker or private person. The Permittee shall, within 30 days of the occurrence, file a report with the Commission describing the cause of the occurrence and the steps taken to avoid future occurrences.

### 11.0 DECOMMISSIONING, RESTORATION, AND ABANDONMENT

### 11.1 Decommissioning Plan

The Permittee shall submit a decommissioning plan to the Commission at least fourteen 14 days prior to the pre-operation meeting, and provide updates to the plan every five years thereafter. The plan shall provide information identifying all surety and financial securities established for decommissioning and site restoration of the project in accordance with the requirements of Minn. R. 7854.0500, subp. 13. The decommissioning plan shall provide an itemized breakdown of costs of decommissioning all project components, which shall include labor and equipment. The plan shall identify cost estimates for the removal of turbines, turbine foundations, underground

collection cables, access roads, crane pads, substations, and other project components. The plan may also include anticipated costs for the replacement of turbines or repowering the project by upgrading equipment.

The Permittee shall also submit the decommissioning plan to the local unit of government having direct zoning authority over the area in which the project is located. The Permittee shall ensure that it carries out its obligations to provide for the resources necessary to fulfill its requirements to properly decommission the project at the appropriate time. The Commission may at any time request the Permittee to file a report with the Commission describing how the Permittee is fulfilling this obligation.

#### 11.2 Site Restoration

Upon expiration of this permit, or upon earlier termination of operation of the project, or any turbine within the project, the Permittee shall have the obligation to dismantle and remove from the site all towers, turbine generators, transformers, overhead and underground cables and lines, foundations, buildings, and ancillary equipment to a depth of four feet. Any agreement for removal to a lesser depth or no removal shall be recorded with the county and shall show the locations of all such foundations. To the extent feasible, the Permittee shall restore and reclaim the site to its pre-project topography and topsoil quality. All access roads shall be removed unless written approval is given by the affected landowner requesting that one or more roads, or portions thereof, be retained. All such agreements between the Permittee and the affected landowner shall be submitted to the Commission prior to completion of restoration activities. The site shall be restored in accordance with the requirements of this condition within 18 months of termination.

### 11.3 Abandoned Turbines

The Permittee shall advise the Commission of any turbines that are abandoned prior to termination of operation of the project. The project, or any turbine within the project, shall be considered abandoned after one year without energy production and the land restored pursuant to Section 11.2 unless a plan is developed and submitted to the Commission outlining the steps and schedule for returning the project, or any turbine within the project, to service.

# 12.0 COMMISSION AUTHORITY AFTER PERMIT ISSUANCE

#### 12.1 Final Boundaries

After completion of construction, the Commission shall determine the need to adjust the final boundaries of the site required for this project in accordance with Minn. R. 7854.1300, subp. 1.

# 12.2 Expansion of Site Boundaries

No expansion of the site boundaries described in this permit shall be authorized without the approval of the Commission. The Permittee may submit to the Commission a request for a change in the boundaries of the site for the project. The Commission will respond to the requested change in accordance with applicable statutes and rules.

#### 12.3 Periodic Review

The Commission shall initiate a review of this permit and the applicable conditions at least once every five years. The purpose of the periodic review is to allow the Commission, the Permittee, and other interested persons an opportunity to consider modifications in the conditions of this permit. No modification may be made except in accordance with applicable statutes and rules.

#### 12.4 Modification of Conditions

After notice and opportunity for hearing, this permit may be modified or amended for cause, including but not limited to the following:

- (a) violation of any condition in this permit;
- (b) endangerment of human health or the environment by operation of the project; or
- (c) existence of other grounds established by rule.

### 12.5 More Stringent Rules

The Commission's issuance of this permit does not prevent the future adoption by the Commission of rules or orders more stringent than those now in existence and does not prevent the enforcement of these more stringent rules and orders against the Permittee.

# 12.6 Right of Entry

Upon reasonable notice, presentation of credentials, and at all times in compliance with the Permittee's site safety standards, the Permittee shall allow representatives of the Commission to perform the following:

- (a) to enter upon the facilities easement of the site property for the purpose of obtaining information, examining records, and conducting surveys or investigations;
- (b) to bring such equipment upon the facilities easement of the property as is necessary to conduct such surveys and investigations;

- (c) to sample and monitor upon the facilities easement of the property; and
- (d) to examine and copy any documents pertaining to compliance with the conditions of this permit.

# 12.7 Proprietary Information

Certain information required to be filed with the Commission under this permit may constitute trade secret information or other type of proprietary information under the Data Practices Act or other law. The Permittee must satisfy requirements of applicable law to obtain the protection afforded by the law.

#### 13.0 PERMIT AMENDMENT

This permit may be amended at any time by the Commission in accordance with Minn. R. 7854.1300, subp. 2. Any person may request an amendment of the conditions of this permit by submitting a request to the Commission in writing describing the amendment sought and the reasons for the amendment. The Commission will mail notice of receipt of the request to the Permittee. The Commission may amend the conditions after affording the Permittee and interested persons such process as is required.

### 14.0 TRANSFER OF PERMIT

The Permittee may request at any time that the Commission transfer this permit to another person or entity. The Permittee shall provide the name and description of the person or entity to whom the permit is requested to be transferred, the reasons for the transfer, a description of the facilities affected, and the proposed effective date of the transfer. The person to whom the permit is to be transferred shall provide the Commission with such information as the Commission shall require to determine whether the new Permittee can comply with the conditions of the permit. The Commission may authorize transfer of the permit after affording the Permittee, the new Permittee, and interested persons such process as is required. The Commission may impose additional conditions on any new permittee as part of the approval of the transfer.

Within 20 days after the date of the notice provided in Section 10.5, the Permittee shall file a notice describing its ownership structure, identifying, as applicable:

- (a) the owner(s) of the financial and governance interests of the Permittee;
- (b) the owner(s) of the majority financial and governance interests of the Permittee's owners; and
- (c) the Permittee's ultimate parent entity (meaning the entity which is not controlled by any other entity).

The Permittee shall immediately notify the Commission of:

- (a) a change in owner(s) of the majority\* financial or governance interests in the Permittee;
- (b) a change in owner(s) of the majority\* financial or governance interests of the Permittee's owners; or
- (c) a sale which changes the parent entity of the Permittee.

\*When there are only co-equal 50/50 percent interests, any change shall be considered a change in majority interest.

The Permittee shall notify the Commission of:

- (a) the sale of a parent entity or a majority interest in the Permittee;
- (b) the sale of a majority interest of the Permittee's owners or majority interest of the owners; or
- (c) a sale which changes the entity with ultimate control over the Permittee.

### 15.0 REVOCATION OR SUSPENSION OF PERMIT

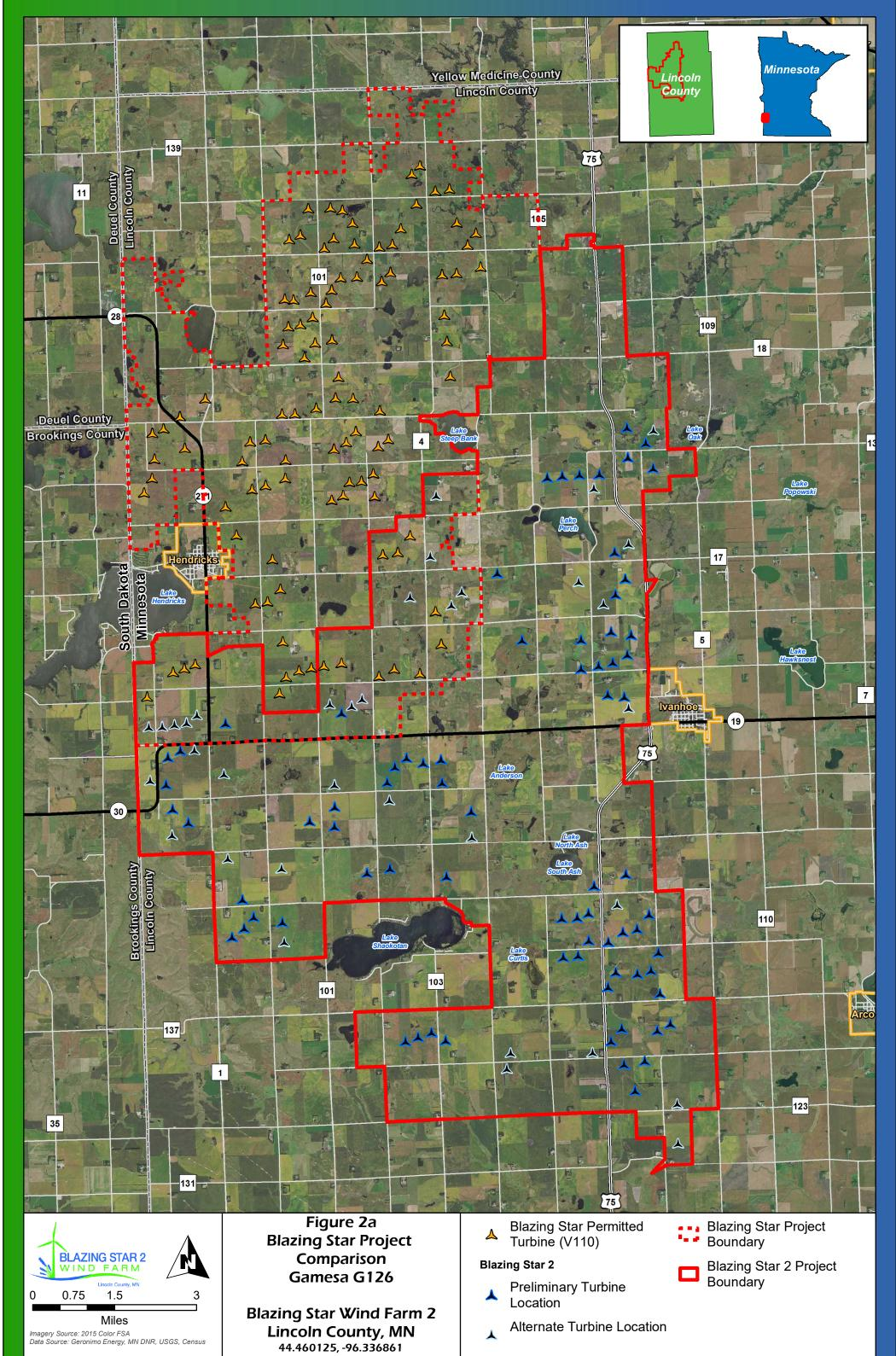
The Commission may take action to suspend or revoke this permit upon the grounds that:

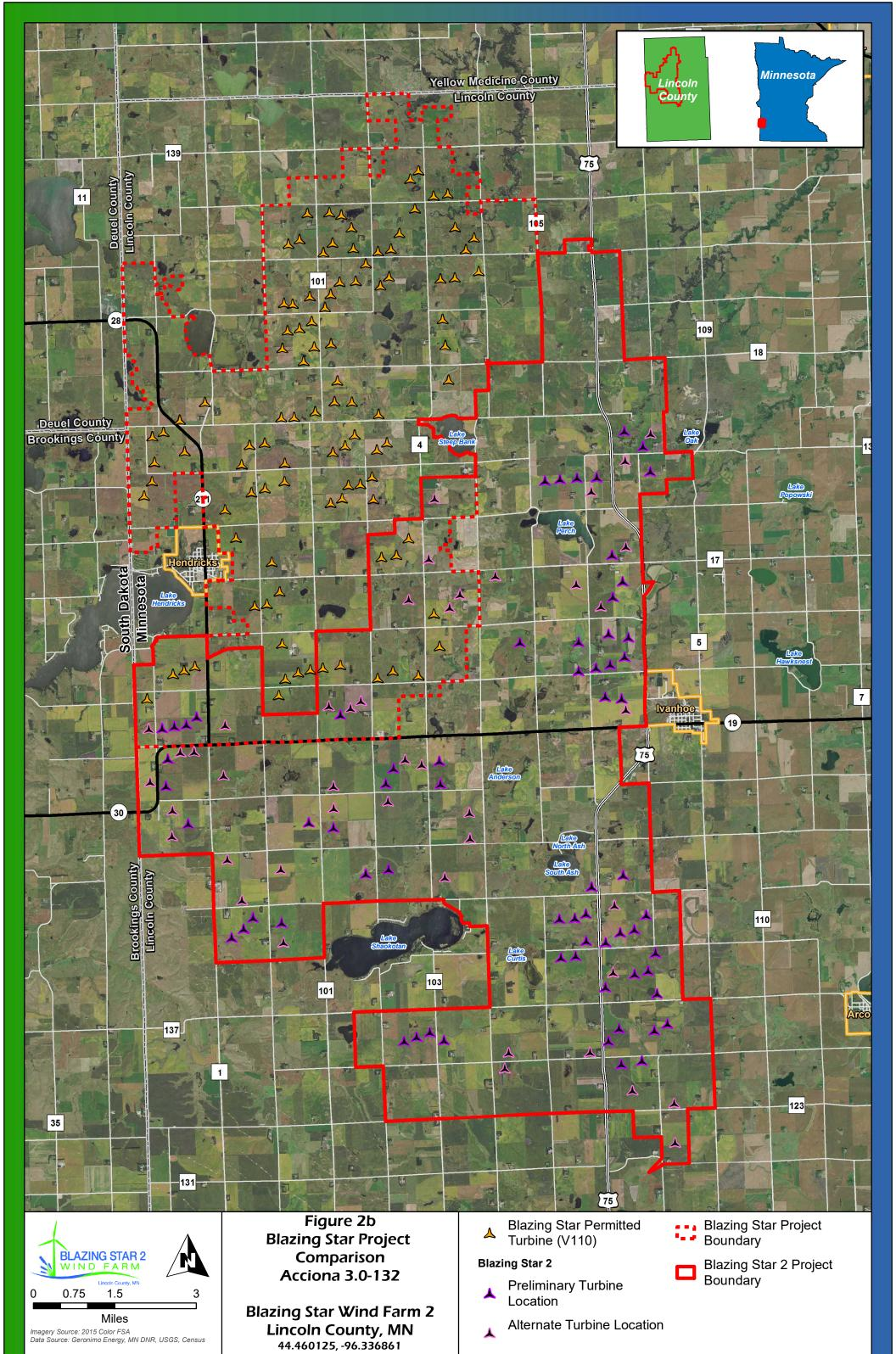
- (a) a false statement was knowingly made in the application or in accompanying statements or studies required of the Permittee, and a true statement would have warranted a change in the Commission's findings;
- (b) there has been a failure to comply with material conditions of this permit, or there has been a failure to maintain health and safety standards;
- (c) there has been a material violation of a provision of an applicable statute, rule, or an order of the Commission; or
- (d) the Permittee has filed a petition with the Commission requesting that the permit be revoked or terminated.

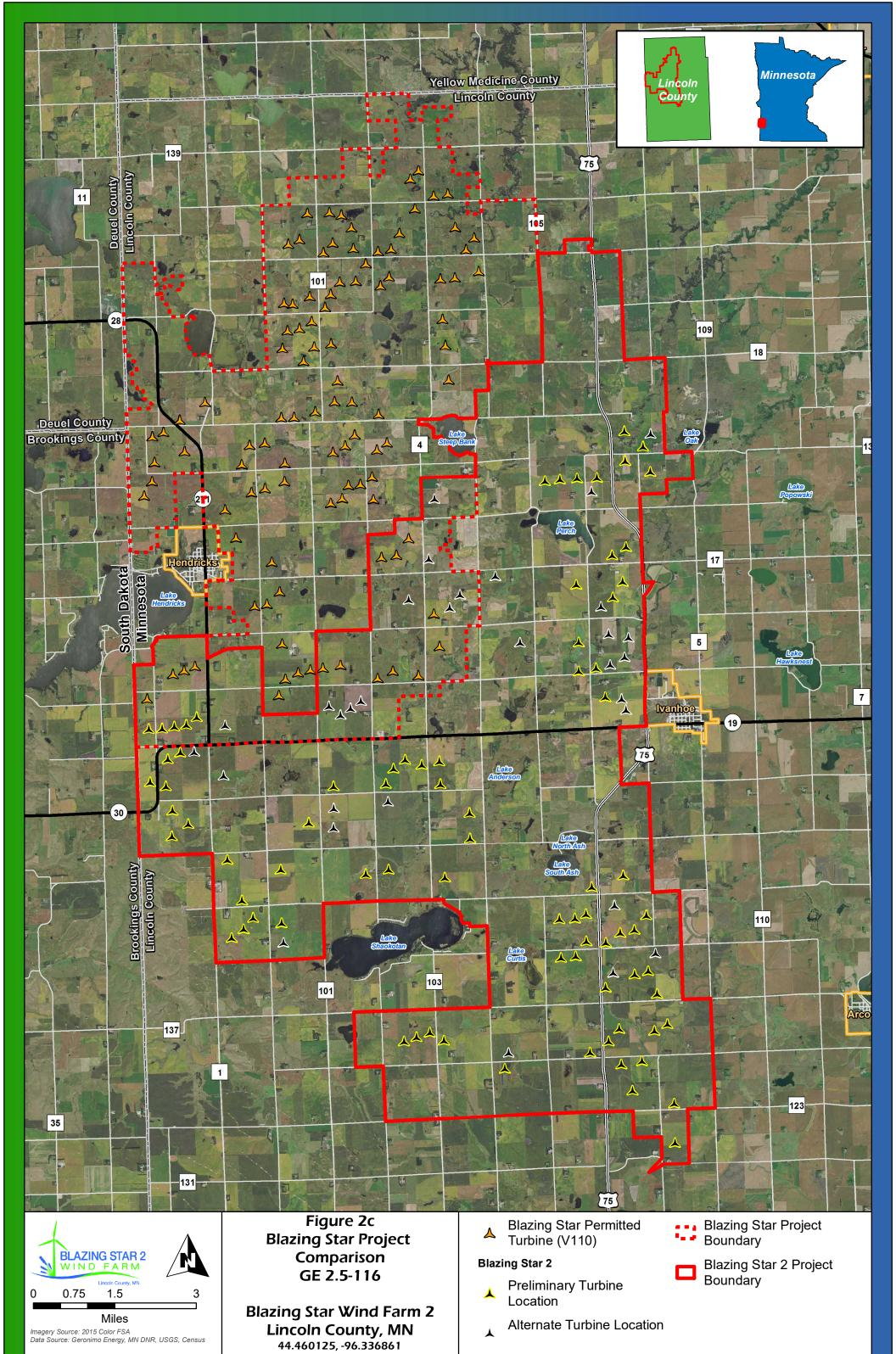
In the event the Commission determines that it is appropriate to consider revocation or suspension of this permit, the Commission shall proceed in accordance with the requirements of Minn. R. 7854.1300 to determine the appropriate action. Upon a finding of any of the above, the Commission may require the Permittee to undertake corrective measures in lieu of having this permit suspended or revoked.

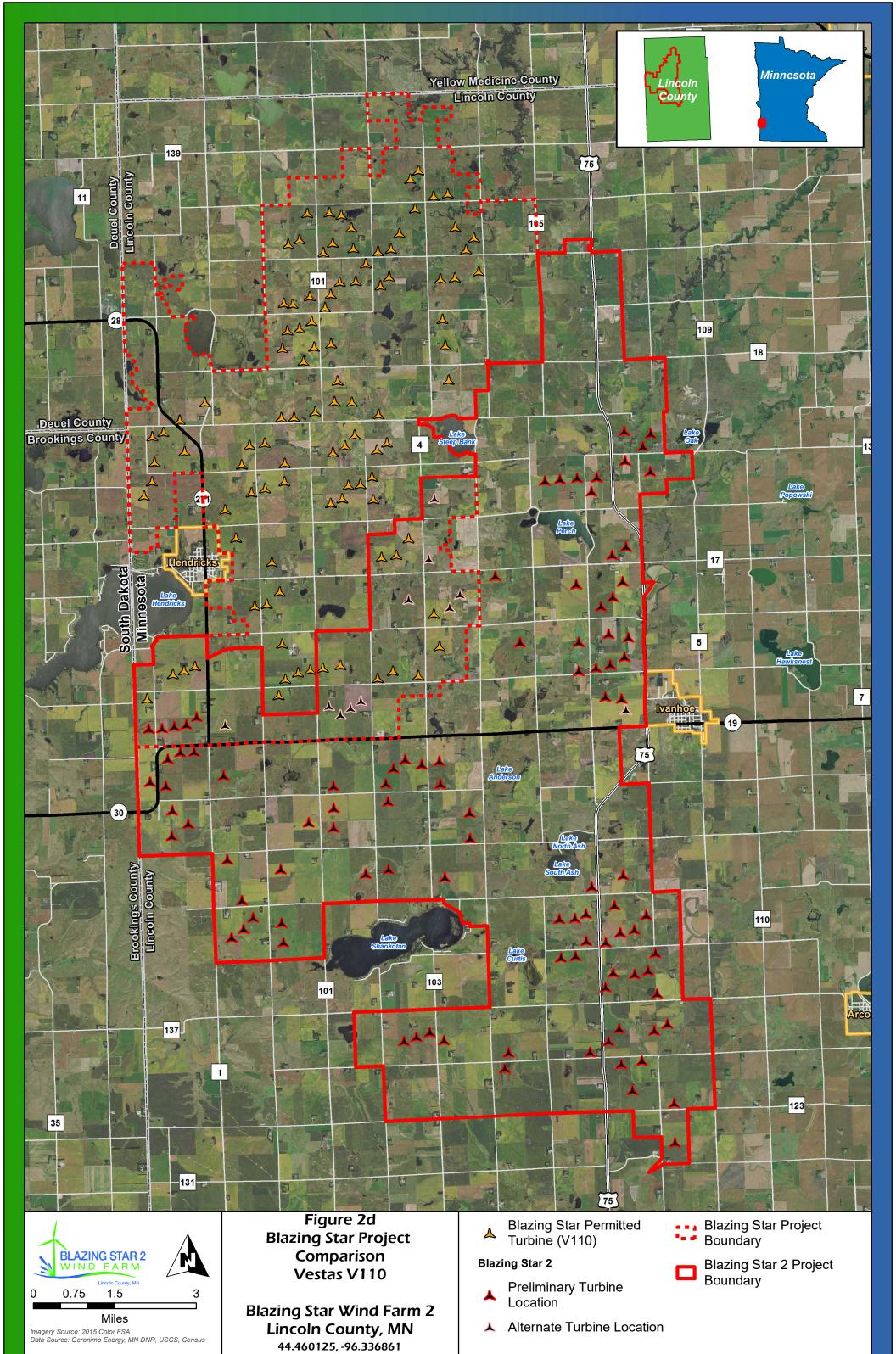
### 16.0 EXPIRATION DATE

This permit shall expire 30 years after the date this permit was approved and adopted.









## MINNESOTA PUBLIC UTILITIES COMMISSION COMPLAINT HANDLING PROCEDURES FOR PERMITTED ENERGY FACILITIES

### A. Purpose

To establish a uniform and timely method of reporting and resolving complaints received by the permittee concerning permit conditions for site preparation, construction, cleanup, restoration, operation, and maintenance.

#### B. Scope

This document describes complaint reporting procedures and frequency.

### C. Applicability

The procedures shall be used for all complaints received by the permittee and all complaints received by the Minnesota Public Utilities Commission (Commission) under Minn. R. 7829.1500 or Minn. R. 7829.1700 relevant to this permit.

#### D. Definitions

**Complaint:** A verbal or written statement presented to the permittee by a person expressing dissatisfaction or concern regarding site preparation, cleanup or restoration or other site and associated facilities permit conditions. Complaints do not include requests, inquiries, questions or general comments.

**Substantial Complaint:** A written complaint alleging a violation of a specific permit condition that, if substantiated, could result in permit modification or suspension pursuant to the applicable regulations.

**Unresolved Complaint:** A complaint which, despite the good faith efforts of the permittee and a person, remains unresolved or unsatisfactorily resolved to one or both of the parties.

**Person:** An individual, partnership, joint venture, private or public corporation, association, firm, public service company, cooperative, political subdivision, municipal corporation, government agency, public utility district, or any other entity, public or private, however organized.

1

# E. Complaint Documentation and Processing

- 1. The permittee shall designate an individual to summarize complaints for the Commission. This person's name, phone number and email address shall accompany all complaint submittals.
- 2. A person presenting the complaint should to the extent possible, include the following information in their communications:
  - a. name, address, phone number, and email address;
  - b. date of complaint;
  - c. tract or parcel number; and
  - d. whether the complaint relates to a permit matter or a compliance issue.
- 3. The permittee shall document all complaints by maintaining a record of all applicable information concerning the complaint, including the following:
  - a. docket number and project name;
  - b. name of complainant, address, phone number and email address;
  - c. precise description of property or parcel number;
  - d. name of permittee representative receiving complaint and date of receipt;
  - e. nature of complaint and the applicable permit condition(s);
  - f. activities undertaken to resolve the complaint; and
  - g. final disposition of the complaint.

### F. Reporting Requirements

The permittee shall commence complaint reporting at the beginning of project construction and continue through the term of the permit. The permittee shall report all complaints to the Commission according to the following schedule:

Immediate Reports: All substantial complaints shall be reported to the Commission the same day received, or on the following working day for complaints received after working hours. Such reports are to be directed to the Commission's Consumer Affairs Office at 1-800-657-3782 (voice messages are acceptable) or consumer.puc@state.mn.us. For e-mail reporting, the email subject line should read "PUC EFP Complaint" and include the appropriate project docket number.

**Monthly Reports:** During project construction and restoration, a summary of all complaints, including substantial complaints received or resolved during the preceding month, shall be filed by the 15th of each month to Daniel P. Wolf, Executive Secretary, Public Utilities Commission, using the eDockets system. The eDockets system is located at: https://www.edockets.state.mn.us/EFiling/home.jsp

If no complaints were received during the preceding month, the permittee shall file a summary indicating that no complaints were received.

## G. Complaints Received by the Commission

Complaints received directly by the Commission from aggrieved persons regarding site preparation, construction, cleanup, restoration, operation and maintenance shall be promptly sent to the permittee.

#### H. Commission Process for Unresolved Complaints

Commission staff shall perform an initial evaluation of unresolved complaints submitted to the Commission. Complaints raising substantial permit issues shall be processed and resolved by the Commission. Staff shall notify the permittee and appropriate persons if it determines that the complaint is a substantial complaint. With respect to such complaints, each party shall submit a written summary of its position to the Commission no later than ten days after receipt of the staff notification. The complaint will be presented to the Commission for a decision as soon as practicable.

#### I. Permittee Contacts for Complaints and Complaint Reporting

Complaints may filed by mail or email to the contact listed on the Complaint Procedures on file in eDockets

This information shall be maintained current by informing the Commission of any changes as they become effective.

## MINNESOTA PUBLIC UTILITIES COMMISSION COMPLIANCE FILING PROCEDURE FOR PERMITTED ENERGY FACILITIES

### A. Purpose

To establish a uniform and timely method of submitting information required by Commission energy facility permits.

## B. Scope and Applicability

This procedure encompasses all known compliance filings required by permit.

### C. Definitions

**Compliance Filing:** A filing of information to the Commission, where the information is required by a Commission site or route permit.

## D. Responsibilities

1. The permittee shall file all compliance filings with Daniel P. Wolf, Executive Secretary, Public Utilities Commission, through the eDockets system. The eDockets system is located at: https://www.edockets.state.mn.us/EFiling/home.jsp

General instructions are provided on the eDockets website. Permittees must register on the website to file documents.

- 2. All filings must have a cover sheet that includes:
  - a. Date
  - b. Name of submitter/permittee
  - c. Type of permit (site or route)
  - d. Project location
  - e. Project docket number
  - f. Permit section under which the filing is made
  - g. Short description of the filing

3. Filings that are graphic intensive (e.g., maps, engineered drawings) must, in addition to being electronically filed, be submitted as paper copies and on CD. Paper copies and CDs should be sent to: 1) Daniel P. Wolf, Executive Secretary, Minnesota Public Utilities Commission, 121 7th Place East, Suite 350, St. Paul, MN 55101-2147, and 2) Department of Commerce, Energy Environmental Review and Analysis, 85 7th Place East, Suite 500, St. Paul, MN 55101-2198.

The Commission may request a paper copy of any electronically filed document.

# PERMIT COMPLIANCE FILINGS<sup>1</sup>

PERMITTEE: Blazing Star Wind Farm 2, LLC

PERMIT TYPE: LWECS Site Permit PROJECT LOCATION: Lincoln County PUC DOCKET NUMBER: IP6985/WS-17-700

Filing Number	Permit Section	Description of Compliance Filing	Due Date
1	4.7	Prairie Protection and Management Plan	30 days prior to submitting Site Plan, if native prairie is present
2	4.12	Notification to Airports	Prior to project construction
3	5.1	Notification of Permit and Complaint Procedures	30 days of permit issuance
4	5.2.1	Field Representative	14 days prior to commencing construction
5	5.2.2	Site Manager	14 days prior to commercial operation
6	5.2.6	National Pollutant Discharge Elimination System (NPDES)/State Disposal System (SDS) Construction Stormwater Permit	In accordance with Minnesota Pollution Control Agency
7	5.2.9	Notification of Pesticide Application	14 days prior to application
8	5.2.10	Invasive Species Protection Plan	14 days prior to pre- construction meeting
9	5.2.12	Identification of Roads	14 days prior to pre- construction meeting

-

<sup>&</sup>lt;sup>1</sup> This compilation of permit compliance filings is provided for the convenience of the permittee and the Commission. It is not a substitute for the permit; the language of the permit controls.

# ATTACHMENT B

Filing Number	Permit Section	Description of Compliance Filing	Due Date
10	5.2.16	Assessment of Television and Radio Signal Reception, Microwave Signal Patterns, and Telecommunications	14 days prior to pre- construction meeting
11	5.2.21	Site Restoration	60 days after completion of restoration
12	5.2.25	Public Safety/Education Materials	Upon request
13	5.4	Engineering Drawings of Collector and Feeder Lines	Submit with the Site Plan
14	5.5.2	Filing Regarding Other Required Permits	14 days prior to pre- construction meeting
15	7.1	Biological and Natural Resource Inventories	30 days prior to pre- construction meeting
16	7.2	Shadow Flicker Data	14 days prior to pre- construction meeting
17	7.3	Wake Loss Studies	14 days prior to pre- construction meeting and annual wake loss with annual report
18	7.4	Post-Construction Noise Methodology	14 days prior to pre- construction meeting
19	7.4	Post-Construction Noise Study	18 months of commercial operation
20	7.5.2	First Annual Audit and Revision of Avian and Bat Protection Plan	14 days prior to pre- construction meeting
21	7.5.2	Annual Report - Avian and Bat Protection Plan	15th of March each year or partial year

# ATTACHMENT B

Filing Number	Permit Section	Description of Compliance Filing	Due Date
22	7.5.3	Quarterly Incident Reports	15th of January, April, July, and October the day following commercial operation
23	7.5.4	Immediate Incident Reports	24 hours of discovery and a report within 7 days
24	8.1	Demonstration of Wind Rights	14 days prior to pre- construction meeting
25	8.2	Power Purchase Agreement	If not obtained within two years issuance of permit
26	8.3	Failure to Construct	If within two years issuance of permit
27	9.0	Complaint Procedures	Prior to start of construction
28	10.1	Pre-Construction Meeting Summary	14 days following meeting
29	10.2	Pre-Operation Meeting Summary	14 days following meeting
30	10.3	Site Plan	14 days prior to pre- construction meeting
31	10.4	Construction Status Reports	Monthly
32	10.5	Commercial Operation	3 days prior to commercial operation
33	10.6	As-Builts	90 days after completion of construction

5

# ATTACHMENT B

Filing Number	Permit Section	Description of Compliance Filing	Due Date
34	10.7	GPS Data	90 days after completion of construction
35	10.8	Project Energy Production	February 1st following each complete or partial year of project operation
36	10.9	Wind Resource Use	February 1st following each complete or partial year of project operation
37	10.10	Emergency Response Plan	14 days prior to pre- construction meeting and revisions 14 days prior to pre-operation meeting
38	10.11	Extraordinary Event	Within 24 hours of discovery
39	11.1	Decommissioning Plan	14 days prior to pre- operation meeting
40	14.0	Notice of Ownership	14 days after operation

6