From:	MN_PUC_PublicAdvisor
То:	<u>Panait, Cezar M (PUC)</u>
Subject:	FW: Pine Bend Pipeline: City of IGH Comments
Date:	Monday, April 12, 2021 11:47:53 AM
Attachments:	IGHcityEngineerCOMMENTS for Pipeline Route Permit Application filed 12 30 2020.pdf

From: Ally Sutherland <asutherland@ighmn.gov>

Sent: Friday, April 09, 2021 12:30 PM

To: MN_PUC_PublicAdvisor <publicadvisor.puc@state.mn.us>

Cc: Jake Moser <jmoser@ighmn.gov>; Hartman, Larry (COMM) <larry.hartman@state.mn.us>; 'byoung@pfcmidstream.com' <byoung@pfcmidstream.com>; Heather Rand <hrand@ighmn.gov>; Thomas J. Kaldunski, P.E. <tkaldunski@ighmn.gov>; Allan Hunting <ahunting@ighmn.gov> **Subject:** Pine Bend Pipeline: City of IGH Comments

This message may be from an external email source.

Do not select links or open attachments unless verified. Report all suspicious emails to Minnesota IT Services Security Operations Center.

Hello,

The City of Inver Grove Heights would like to submit the following comments for the Pine Bend Pipeline routing permit application.

We have reviewed the proposed pipeline alignment against on the following preliminary plans by the Dakota County and the City of Inver Grove Heights. Attached are redlined exhibits showing the areas identified below:

- 1. Veterans Memorial Greenway Trail
 - a. There's a proposed box culvert underpass to consider avoiding under Rich Valley Blvd. See attached map for proposed trail alignment.
- 2. Future Rich Valley Blvd (CR 71) ROW needs
 - a. Identified in 2016 Dakota County Pine Bend Arterial Connector Study. See attached map for proposed alignment.
- 3. Use diligence in planning for installation near a steep slope north of ~11280 Rich Valley Blvd. (Alan Bebel).
 - a. City Engineer is concerned of slope stability and stormwater/erosion effects.

Thank you. Please reach out to Jake Moser (<u>jmoser@ighmn.gov</u>) if you have any questions.

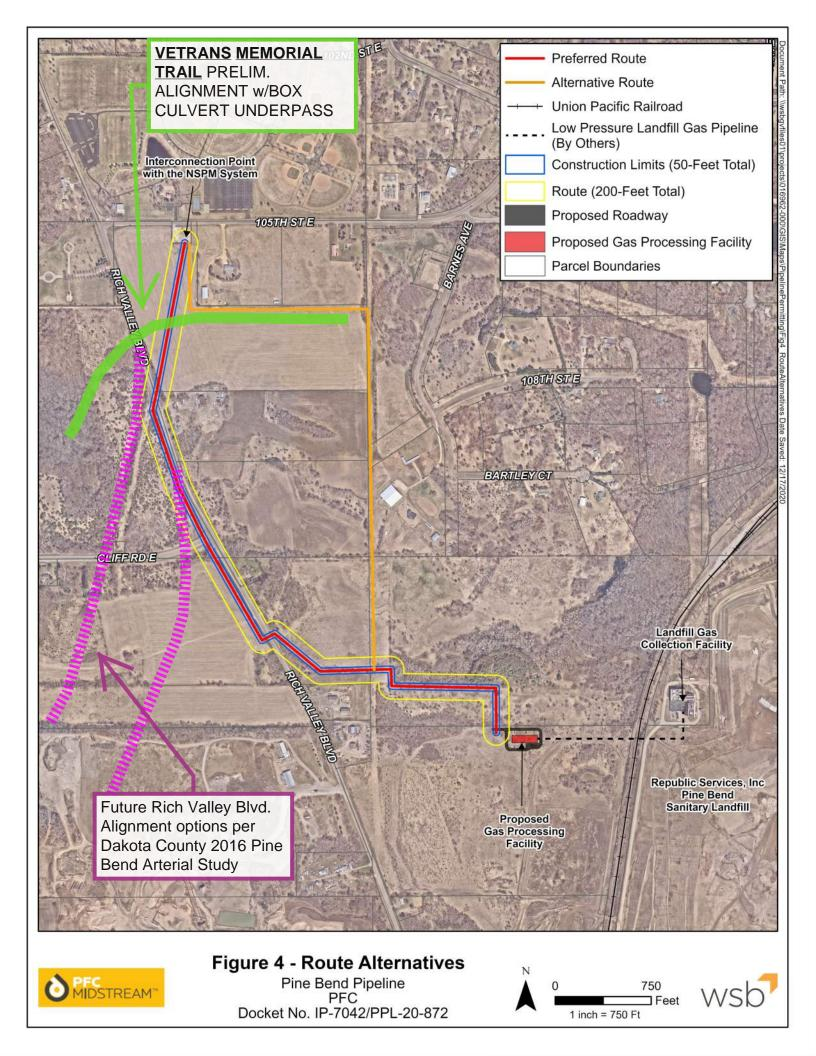
Ally

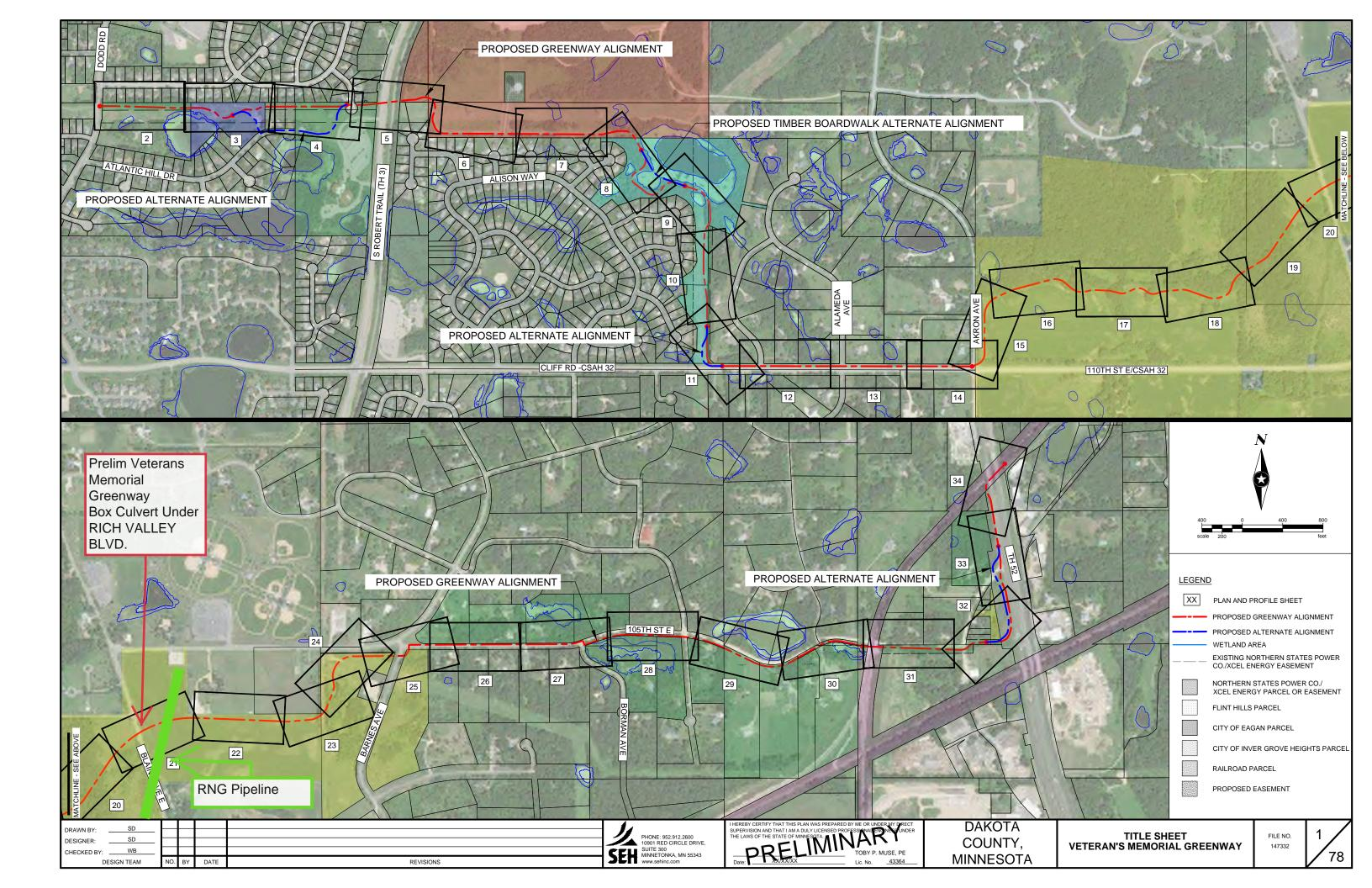
Ally Sutherland | Environmental Specialist Tel: (651) 604-8511

Tel: (651) 604-8511 City of Inver Grove Heights | 8150 Barbara Avenue | Inver Grove Heights | Minnesota | 55077

asutherland@ighmn.gov | www.ighmn.gov








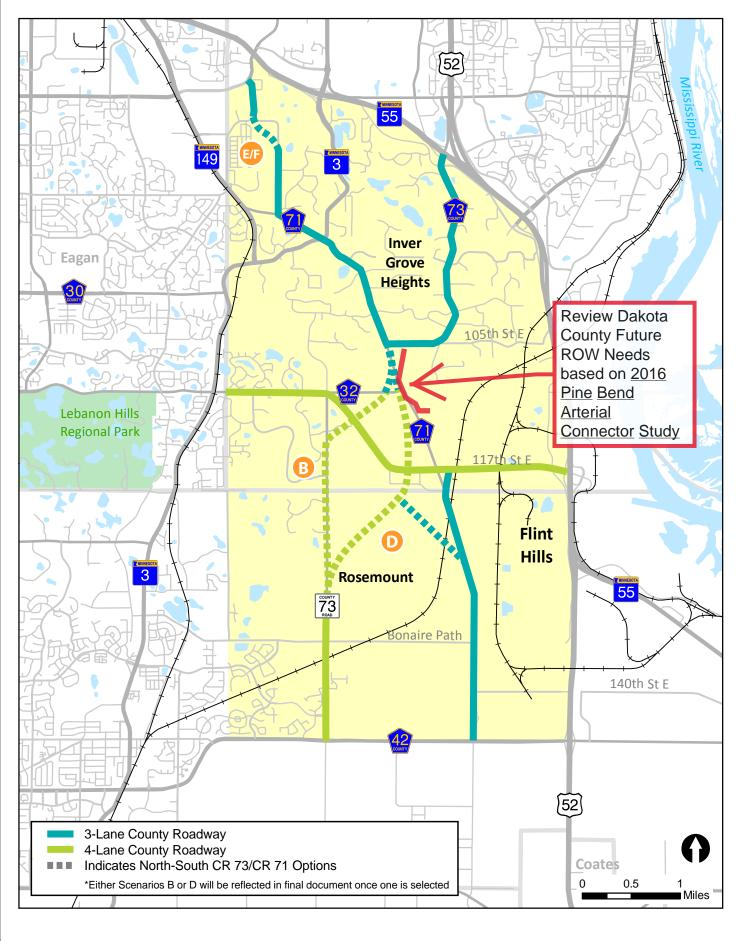


VETERAN'S MEMORIAL GREENWAY



			30	2 30	60
			scale 15		feet
	1400				
RNG ROUTE				SEE SHEET 21	
		KEYED N (A) MO (B) PO (C) B6 (D) INS (E) INS (F) INS		OCATION VITH STORM SEWER SY: E	STEM)
				9	00
	· · · · · · · · · · · ·		· · · · · · · · · · · · · · · · · · ·	8	95
				8	95
	· · · · · · · · · · · · · · · · · · ·	-0.67% 			95 90
				8	
				8	90
				8	90
				8	90
		450.53		8	90

Figure 30 Overall Transportation System Needs







SRF